#### LAND DEVELOPMENT REGULATION ADVISORY BOARD (LDRAB) LAND DEVELOPMENT REGULATION COMMISSION (LDRC)

**JUNE 25, 2014 MEETING** 

#### **AMENDMENTS TO THE AGENDA**

(Updated 6/24/14)

1 2 3

4 5 6

> 7 8

9 10

11

19 20

25

36

41

57 58 59

#### Agenda, Item B.1, Exhibit B, Inland Logistics Center

Re-order Agenda: Upon completion of LDRAB review of item B.1, Exhibit B, Inland Logistics Center, convene as the LDRC to make the Consistency Determination, and then reconvene as the LDRAB.

#### #2 Exhibit C – Article 3.B.17.A, Purpose and Intent, Part 5, Page 14 of 31 (line 16)

#### A. Purpose and Intent

These regulations are intended to provide supplemental standards for AGE specific PUD, TDD and PO districts applications development within an Agricultural Enclave (AGE), as necessary to ensure compliance with related goals, policies and objectives of the Plan, and F.S. 163.3162, and a Site Specific AGE FLU amendment. The AGE must include appropriate new urbanism concepts to achieve clustering, mixed use development, the creation of rural village and city centers, and the transfer of development rights within the boundaries of an AGE. The Plan allow oned as a TTD as contained in This is accomplished by use of Art. 3.F.5, Traditional Town Development (TTD), and an AGE Future Land Use Atlas (FLUA) amendment Conceptual Plan, which establishes Natural, Suburban and Urban the Transects within an AGE or developed as a single, or series of, Development Orders.

#### #3 Exhibit C – Art. 3.B.17.B.1, Tier Requirements, Part 5, page 14 of 31 (lines 22 – 24)

#### **BC.** Applicability

The provisions of the AGEO shall apply to <del>any application for a rezoning for</del> property <del>located</del> within an AGE. Properties with an AGE FLU designation, may only be rezoned to a TDD, PUD or PO district

**Tier Requirements** 

The Urban/Suburban Tier Requirements of the ULDC shall apply within the Urban and Suburban Transects, unless stated otherwise.

- Exhibit C Article 3.B.17.E.1.a, Urban and Suburban Transects, Part 5, Page 15 of 31 (lines 5 - 9)
- E. Use Regulations and Standards
  - 1. AGE FLUA Conceptual Plan Transects
    - **Developable Urban and Suburban Transects**

All uses within the Developable Urban or Suburban Transects, shall be located within and in accordance with the standards applicable to a TMD, TND, MUPD or PUD Pod, as designated on the Master Plan, unless stated otherwise herein or in the AGE FLUA Conceptual Plan.

Exhibit C - Article 3.B.17.F, Traditional Town Development Exceptions, Part 5, Page 19 of 31 #5 (line 34)

#### **Traditional Town Development (TTD) Exceptions**

Exceptions from the requirements of Art. 3.F, Traditional Development Districts (TDDs) may be permitted or required for an AGE TTD, in accordance with the following:

**TTD Land Use Allocation** 

The minimum and maximum land use mix for an AGE TTD shall comply with Table 3.F.5.D, Traditional Town Development Land Use Allocations, unless stated otherwise in the FLUA Conceptual Plan.

U:\Zoning\CODEREV\2014\LDRAB\Meetings\6-25-14 Special Meeting\4 Final Packet\0 - FINAL Amendments to the Agenda 6-25-14.docx

#### Notes:

<u>Double underlined</u> indicates <u>new</u> text or previously stricken text to remain. <del>puble Stricken</del> indicates text to be <del>del</del>

Italicized indicates text to be relocated. Source is noted in bolded brackets [Relocated from: ]. .... A series of four bolded ellipses indicates language omitted to save space.





June 18, 2014

#### Department of Planning, Zoning & Building

2300 North Jog Road West Palm Beach, FL 33411-2741 (561) 233-5000

Planning Division 233-5300
Zoning Division 233-5200
Building Division 233-5100
Code Enforcement 233-5500
Contractors Certification 233-5525
Administration Office 233-5005
Executive Office 233-5228
www.pbcgov.com/pzb

Palm Beach County Board of County Commissioners

Priscilla A. Taylor, Mayor

Paulette Burdick, Vice Mayor

Hal R. Valeche

Shelley Vana

Steven L. Abrams

Mary Lou Berger

Jess R. Santamaria

**County Administrator** 

Robert Weisman

Mr. Wesley Blackman, AICP, Chairman, and Members of the Land Development Regulation Advisory Board (LDRAB) 241 Columbia Drive Lake Worth, FL 33460

RE: June 25, 2014 LDRAB/LDRC Special Meeting

Dear Mr. Blackman & Board Members:

Attached please find the agenda and supporting materials to assist you in preparing for the LDRAB/LDRC hearing on Wednesday, June 25, 2014.

The meeting will commence at **2:00 p.m.** in the Vista Center 1<sup>st</sup> Floor Kenneth S. Rogers Hearing Room (VC-1W-47), located at 2300 North Jog Road, West Palm Beach, Florida.

If you should have any questions or require additional information, please contact me at (561) 233-5206 or via email at <a href="WCross@pbcgov.org">WCross@pbcgov.org</a>, or Monica Cantor, Senior Site Planner at (561) 233-5205, or via email at <a href="MCantor@pbcgov.org">MCantor@pbcgov.org</a>.

Sincerely,

William Cross. AICP

Principal Site Planner, Zoning Division

Attachments: June 25, 2014 LDRAB/LDRC Agenda

c: Verdenia C. Baker, Deputy County Administrator Rebecca D. Caldwell, Executive Director, PZB Lorenzo Aghemo, Planning Director Robert P. Banks, Chief Land Use County Attorney Leonard W. Berger, Chief Assistant County Attorney Jon MacGillis, ASLA, Zoning Director Maryann Kwok, Chief Planner, Zoning Monica Cantor, Senior Site Planner, Zoning

"An Equal Opportunity
Affirmative Action Employer"

U:\Zoning\CODEREV\2014\LDRAB\Meetings\6-25-14\4 Final Packet\1 - Transmittal Letter.docx

### PALM BEACH COUNTY

# LAND DEVELOPMENT REGULATION ADVISORY BOARD (LDRAB) LAND DEVELOPMENT REGULATION COMMISSION (LDRC)

**JUNE 25, 2014** 

#### **BOARD MEMBERS**

Wesley Blackman, AICP, Chair (PBC Planning Congress)

David Carpenter, RLA, Vice Chair (District 2)

Barbara Katz (District 3)

Jim Knight (District 4)

Lori Vinikoor (District 5)

Mike Zimmerman (District 6)

Henry D. Studstill, (District 7)

**James M. Brake** (Member at Large/Alternate)

Leo Plevy (Member at Large/Alternate)

Vacant (District 1)

Raymond Puzzitiello (Florida Atlantic Builders Assoc.)

Joni Brinkman (Palm Beach League of Cities)

**Terrence N. Bailey** (Florida Engineering Society)

**Jerome I. Baumoehl** (American Institute of Architects)

Edward E. Tedtmann (Environmental Organization)

Frank Gulisano (Realtor's Assoc. of the Palm Beaches)

**Gary Rayman** (Fl. Surveying and Mapping Society)

Vacant (Condominium Association)

Vacant (Association Gen. Cont. of America)

**Board of County Commissioners** 

Priscilla A. Taylor, Mayor, District 7

Paulette Burdick, Vice Mayor, District 2

Hal R. Valeche Commissioner, District 1

Shelley Vana Commissioner, District 3

Steven L. Abrams, Commissioner, District 4

Mary Lou Berger Commissioner, District 5

Jess R. Santamaria Commissioner, District 6

Robert Weisman County Administrator



"An Equal Opportunity – Affirmative Action Employer" 2300 North Jog Road, West Palm Beach, Florida 33411 (561) 233-5200

U:\Zoning\CODEREV\2014\LDRAB\Meetings\6-25-14\4 Final Packet\2 - Coverpage.docx



## LAND DEVELOPMENT REGULATION ADVISORY BOARD (LDRAB) LAND DEVELOPMENT REGULATION COMMISSION (LDRC)

## WEDNESDAY, JUNE 25, 2014 AGENDA 2300 NORTH JOG ROAD

KEN ROGERS HEARING ROOM - 1<sup>ST</sup> FLOOR (VC-1W-47) 2:00 P.M.

#### A. CALL TO ORDER/CONVENE AS LDRAB

- 1. Roll Call
- 2. Additions, Substitutions and Deletions
- 3. Motion to Adopt Agenda
- 4. Adoption of May 28, 2014 Minutes (Exhibit A)

#### B. ULDC AMENDMENTS

- 1. Exhibit B Inland Logistics Center
- 2. Exhibit C Agricultural Enclave Overlay

#### C. CONVENE AS LDRC

- 1. Proof of Publication
- 2. Consistency Determinations See Exhibits listed above B.1 thru B.2.

### D. ADJOURN AS LDRC AND RECONVENE AS LDRAB

#### **E. PUBLIC COMMENTS**

#### F. STAFF COMMENTS

- Use Regulations Project Status
   Round of Amendments 2014-02
- G. ADJOURN

 $\label{localize} \mbox{U:\Zoning\CODEREV\2014\LDRAB\Meetings\6-25-14 Special Meeting\4 Final Packet\3 - Agenda.docx} \label{localize}$ 

# PALM BEACH COUNTY LAND DEVELOPMENT REGULATION ADVISORY BOARD (LDRAB) LAND DEVELOPMENT REGULATIONS COMMISSION (LDRC)

(Updated 6-19-14)

#### Minutes of May 28, 2014 Meeting

On Wednesday, May 28, 2014 the Palm Beach County Land Development Regulation Advisory Board (LDRAB), met in the Ken Rogers Hearing Room, (VC-1W-47), at 2300 North Jog Road, West Palm Beach, Florida.

#### A. Call to Order/Convene as LDRAB

#### 1. Roll Call

Chair Wes Blackman called the meeting to order at 2:03 p.m. Zona Case, Code Revision Zoning Technician, called the roll.

#### **Members Present:** 13

Wesley Blackman (PBC Planning Congress)
Jim Knight (District 4)
Lori Vinikoor (District 5)
Michael Zimmerman (District 6)
Henry Studstill (District 7)
Raymond Puzzitiello (Gold Coast Build. Assoc.)
Joni Brinkman (League of Cities)

Terrence Bailey (Florida Eng. Society)
Edward Tedtmann (Environmental Organization)
Frank Gulisano (PBC Board of Realtors)
Gary Rayman (Fl. Surveying & Mapping Society)

James Brake (Member at Large, Alt.)
Leo Plevy (Member at Large, Alt.)

#### Vacancies: 3

(District 1)

(Assoc. General Contractors of America) (Condominium/HOA Association)

#### Members Absent: 3

David Carpenter (District 2) Barbara Katz (District 3) Jerome Baumoehl (AIA)

#### **County Staff Present:**

Leonard W. Berger, Chief Assistant County Atty
Jon MacGillis, ASLA Zoning Director, Zoning
Mary Ann Kwok, AICP Chief Planner, Zoning
Barbara Pinkston, Principal Site Planner, Zoning
Rodney Swonger, Senior Planner, Zoning
William Cross, AICP, Principal Site Planner, Zoning
Monica Cantor, Senior Site Planner, Zoning
Lauren Dennis, Site Planner II, Zoning
Scott Rodriguez, Site Planner II, Zoning
Zona Case, Zoning Technician, Zoning
Erin Fitzhugh-Sita, AICP, Senior Planner, Planning

#### 2. Additions, Substitutions, and Deletions

Mr. Blackman noted that staff distributed an addendum to the agenda.

#### 3. Motion to Adopt Agenda

Motion to adopt agenda, as amended, by Mr. Puzzitiello, seconded by Ms. Vinikoor. Motion passed (13-0).

#### 4. Adoption of April 23, 2014 Minutes (Exhibit A)

Motion to adopt by Ms. Vinikoor, seconded by Mr. Puzzitiello. Motion passed, (13-0).

### **B. ULDC AMENDMENTS**

#### 1. Exhibit B – Northlake Boulevard Overlay Zone (NBOZ)

Mr. Cross explained the amendment provides additional time for property owners in Palm Beach County to comply with Design Guidelines for both landscape and signage, for consistency with other jurisdictions within the Northlake Boulevard Overlay Zone (NBOZ).

Motion to adopt by Mr. Puzzitiello, seconded by Mr. Brake. Motion passed (13-0).

#### 2. Exhibit C - Residential Setback Exceptions and ZLL Encroachments

Mr. Cross explained the amendment will allow for minor encroachments of hurricane impact shutters and decorative architectural treatment in setbacks.

Motion by Ms. Vinikoor, seconded by Mr. Gulisano to approve with the possibility that lines 33 - 35 addressing impact shutters overhead clearance may be withdrawn. Motion passed (13-0).

#### 3. Exhibit D – URAO/IRO Alternative Parking Lot Design Options

Mr. Cross explained optional standards that exist in the URAO related to parking lot design. The amendment will clarify options, retain flexibility and address scrivener's errors.

Motion by Mr. Brake, seconded by Studstill. Motion passed (13-0).

#### 4. Exhibit E - Digital Fuel Price Signage

Mr. Cross thanked subcommittee participants and indicated that the draft incorporates recommendations from the subcommittee. He referenced revisions on the add/delete sheet

LDRAB/LDRC

# PALM BEACH COUNTY LAND DEVELOPMENT REGULATION ADVISORY BOARD (LDRAB) LAND DEVELOPMENT REGULATIONS COMMISSION (LDRC)

(Updated 6-19-14)

#### Minutes of May 28, 2014 Meeting

to be incorporated in the amendment and explained that the primary purpose of the amendment is to respond to BCC direction as related to the County Fuel Price Signs Ordinance.

Several Board members inquired about the proposed amendments which include setback exemptions, electronic message signs location, the County Fuel Price Ordinance, and light intensity. Mr. Cross responded by indicating that existing time and temperature signs would not be in violation as they were previously exempted. Regarding fuel signage, this amendment recognizes that existing signs do not have to comply with Table 8.G.3.B, Setbacks, since only new sign technology will be used in the existing sign area. Mr. Cross also clarified that the add delete exempts fuel price, time and temperature signs from location requirement, except for residential, which requires a minimum setback of 100 feet. He also indicated that per County ordinance, cash and credit pricing shall be indicated. Regarding light intensity, he clarified that 30 watts is equivalent to 300 lumens which has been documented in numerous studies to be sufficiently bright in the daytime.

Mr. Bailey requested staff to correct the terminology "cuts" used in the draft from the manufactures catalog to "cut sheets". Additionally, he requested clarification on the size of Lake Worth Drainage District (LWDD) canal right-of-way (ROW), specifically the E-1 canal, as the current language requires 100-feet canal ROW to qualify for an increase in the letter height for fuel price signs. Mr. MacGillis suggested 80-feet canal ROW and that staff would check the typical canal ROW width in the LWDD.

Motion by Ms. Vinikoor to approve, as amended, including the revision of the ROW canal width, seconded by Mr. Bailey. Motion passed (13-0).

#### 5. Exhibit F - SFWMD Accessory Radio Towers

Mr. Cross explained that County staff and South Florida Water Management District (SFWMD) staff coordinated to address telemetry tower facilities in the Glades area. Mr. Cross noted that one site south of Belle Glade that is located on State owned land has an existing 200 foot tower that will be replaced with a new self support tower.

Ms. Dadrian, representing the SFWMD, explained that the new self supported 300 foot structure is needed for operations around Lake Okeechobee and the Glades area, particularly to accommodate equipment and to manage various drainage and flood control systems. She clarified that the tower is strictly for SFWMD use only and would not be utilized for commercial purposes. Mr. MacGillis clarified that if the District utilizes the tower for commercial purposes that would be considered a change of use, making it subject to standards for Commercial Communication Towers based on the tower type.

The amendment will include correction to the use of "EPA" acronym to distinguish between the Everglades Protection Area and the Environmental Protection Area brought to staff's attention by Ms. Vinikoor. The acronym for the Everglades Protection Area will be "EvPA".

Motion by Ms. Brinkman, as amended, seconded by Mr. Puzzitiello. Motion passed (13-0).

### 6. Exhibit G - Outdoor Shooting Range

Mr. Rodriguez explained the use was previously reviewed as part of the Use Regulations Project and was presented to the LDRAB with Recreation in 2013. Proposed revisions to the use were made at that time. At the request of Palm Beach County Facilities Development and Operations (FDO) and the Florida Wildlife Commission (FWC), amendments have been rescheduled to the 2014-01 Round in anticipation of a proposed shooting range.

Ms. Vinikoor asked if staff could clarify or insert separation distance requirements for outdoor archery ranges. Staff agreed to research the topic further and consider an additional standard to clarify the separation distance.

Motion by Mr. Puzzitiello, seconded by Mr. Gulisano. Motion passed (13-0).

# PALM BEACH COUNTY LAND DEVELOPMENT REGULATION ADVISORY BOARD (LDRAB) LAND DEVELOPMENT REGULATIONS COMMISSION (LDRC)

(Updated 6-19-14)

#### Minutes of May 28, 2014 Meeting

#### 7. Exhibit H - Art. 7, Landscaping

Ms. Pinkston explained that the amendment will allow for the use of a greater variety of plant material, and improve viability of the planted material, especially on residential lots.

Ms. Brinkman, questioned if the interior island landscape width in the Minimum Tier Requirements Table 7.C.3, was being relocated as the amendment showed that section to be deleted. Ms. Pinkston explained that the measurements were already located in the Code and having it in the Minimum Tier Requirements table was redundant.

Ms. Colleen Walter, representing Urban Kilday Design Studio, asked if staff could add "trees" to note number 5 related to planting. Ms. Pinkston agreed to add "trees" to the note.

Motion by Mr. Gulisano, as amended, seconded by Ms. Vinikoor. Motion passed (13-0).

#### 8. Exhibit I - Privately Initiated Amendment (PIA) 2014-376 Bay Door Orientation

Ms. Dennis explained the amendment would allow bay doors to face residential properties meeting specific criteria. Ms. Dennis briefly described the exemptions that would apply and additional mitigation that would be required.

Motion by Mr. Brake, seconded by Mr. Knight. Motion passed (13-0).

#### 9. Exhibit J - Inland Logistic Center

Mr. Blackman advised that Ms. Brinkman would be recusing herself from any discussions or vote on the Inland Logistics Center Exhibit, having provided a completed Voting Conflict Form 8B.

Mr. Cross described the general boundaries of the Glades Area Overlay (GAO), which generally encompasses the unincorporated areas located within the Urban Service Area of the Glades Tier and bordering Belle Glade, Pahokee, South Bay and Canal Point. A map of the Inland Logistics Center was also shown delineating the general location in-between South Bay and Belle Glade.

Mr. Cross explained that the parcel has an Industrial Land Use designation, and that the Planning Division recently presented related Comprehensive Plan amendments to the BCC. He clarified that the proposed amendments will apply to any project within the GAO, not just the ILC.

Mr. Tedtmann asked if the project would interfere with the flow-way from Lake Okeechobee to the Everglades. Ms. Colleen Walter, with Urban Design Kilday Studios, representing Florida Crystals, responded that a settlement agreement took place with several local and state environmental stakeholders, including Department of Environmental Protection (DEP), to address environmental concerns and to agree upon the location of the ILC.

Mr. Knight asked about the project moving forward in the event of a recession occurring. Ms. Walter explained that the project has a long development horizon and is potentially planned as a Planned Industrial Park (PIPD). Once the development is platted, development will commence.

Mr. MacGillis briefly explained the Type I waiver process that is beneficial to the project and said the Development Review Office (DRO) would approve a final subdivision plan after the master plan is approved by the Board of County Commissioners (BCC).

Motion by Mr. Puzzitiello, seconded by Mr. Brake. Motion passed (12-0).

#### C. CONVENE AS LDRC

### 1. Proof of Publication

Motion to approve by Mr. Puzzitiello, seconded by Ms. Vinikoor. Motion passed (13 - 0).

#### 2. Consistency Determination

# PALM BEACH COUNTY LAND DEVELOPMENT REGULATION ADVISORY BOARD (LDRAB) LAND DEVELOPMENT REGULATIONS COMMISSION (LDRC)

(Updated 6-19-14)

#### Minutes of May 28, 2014 Meeting

Ms. Erin Fitzhugh-Sita stated that the proposed amendments, Agenda items B.1 through B.9 and the previously presented amendments, Exhibits K through Q are consistent with the Comprehensive Plan.

Ms. Brinkman clarified to the Board that she had also recused herself from item "P" (RVPD Real Estate Sales Office). Mr. Blackman noted

Motion to approve consistency determination by Ms. Vinikoor, seconded by Mr. Brake. The motion passed (12 - 0) for Exhibit P, and (13 - 0) for all other Exhibits.

#### D. ADJOURN AS LDRC AND RECONVENE AS LDRAB

#### **E. PUBLIC COMMENTS**

There were no public comments.

#### F. STAFF COMMENTS

#### 1. Use Regulations Project Status

Ms. Cantor provided an update on the status of the Use Regulations Project and informed the Board the next Subcommittee meeting will be on June 18, 2014 to address Residential Uses.

Mr. Rodriguez provided a brief update on the recent meeting with Animal Care and Control (ACC), interested parties, commercial kennel business owners and Zoning staff regarding Commercial Kennels operating in residential zoning districts. The item will be part of the Commercial use classification. He noted that additional meetings will take place and they are open to the public.

#### 2. June 25, 2014, Special LDRAB Meeting

Mr. Cross reiterated that the next LDRAB meeting in June will include amendments applicable to Minto West Development.

#### 3. Architectural Elevation Subcommittee for Fall 2014

Ms. Cantor noted that per BCC direction, staff will establish an Architectural subcommittee to convene in September to review requirements for architectural elevations at the Zoning Commission. Mr. Knight, Mr. Bailey and Mr. Blackman volunteered to participate. Mr. Brake will be alternate.

Motion to approve participation of LDRAB members in subcommittee by Ms. Vinikoor, seconded by Mr. Brake. The motion passed (13 - 0).

Mr. Cross also advised that Mr. Richard Kozell had submitted his resignation from the Land Development Review Advisory Board.

#### G. ADJOURN

The Land Development Regulation Advisory Board meeting adjourned at 3:13 p.m.

Recorded tapes of all LDRAB meeting are kept on file in the Palm Beach County Zoning/Code Revision office and can be requested by contacting the Code Revision Section at (561) 233-5213.

# FORM 8B MEMORANDUM OF VOTING CONFLICT FOR COUNTY, MUNICIPAL, AND OTHER LOCAL PUBLIC OFFICERS

LAST NAME—FIRST NA Brinkman Joni	AME-MIDDLE NAME		[ · · · · · · · · · · · · · · · · · · ·	NAME OF BOARD, COUNCIL, COMMISSION, AUTHORITY, OR COMMITTEE PBC Land Development Regulation Advisory Board							
MAILING ADDRESS 201 Rex Ct			WHICH I SERVE	IS A UNIT OF:	THORITY OR COMMITTEE ON						
CITY		COUNTY	O CITY	COUNTY	OTHER LOCAL AGENCY						
MAILING ADDRESS  201 Rex Ct  CITY  Palm Springs  Palm Beach  DATE ON WHICH VOTE OCCURRED		1	NAME OF POLITICAL SUBDIVISION: Palm Beach County								
DATE ON WHICH VOTE 5-28-14	OCCURRED		MY POSITION IS	: D ELECTIVE	□X APPOINTIVE						

#### WHO MUST FILE FORM 8B

This form is for use by any person serving at the county, city, or other local level of government on an appointed or elected board, council, commission, authority, or committee. It applies equally to members of advisory and non-advisory bodies who are presented with a voting conflict of interest under Section 112.3143, Florida Statutes.

Your responsibilities under the law when faced with voting on a measure in which you have a conflict of interest will vary greatly depending on whether you hold an elective or appointive position. For this reason, please pay close attention to the instructions on this form before completing the reverse side and filing the form.

#### INSTRUCTIONS FOR COMPLIANCE WITH SECTION 112.3143, FLORIDA STATUTES

A person holding elective or appointive county, municipal, or other local public office MUST ABSTAIN from voting on a measure which inures to his or her special private gain or loss. Each elected or appointed local officer also is prohibited from knowingly voting on a measure which inures to the special gain or loss of a principal (other than a government agency) by whom he or she is retained (including the parent organization or subsidiary of a corporate principal by which he or she is retained); to the special private gain or loss of a relative; or to the special private gain or loss of a business associate. Commissioners of community redevelopment agencies under Sec. 163.356 or 163.357, F.S., and officers of independent special tax districts elected on a one-acre, one-vote basis are not prohibited from voting in that capacity.

For purposes of this law, a "relative" includes only the officer's father, mother, son, daughter, husband, wife, brother, sister, father-in-law, mother-in-law, son-in-law, and daughter-in-law. A "business associate" means any person or entity engaged in or carrying on a business enterprise with the officer as a partner, joint venturer, coowner of property, or corporate shareholder (where the shares of the corporation are not listed on any national or regional stock exchange).

#### **ELECTED OFFICERS:**

In addition to abstaining from voting in the situations described above, you must disclose the conflict:

PRIOR TO THE VOTE BEING TAKEN by publicly stating to the assembly the nature of your interest in the measure on which you are abstaining from voting; and

WITHIN 15 DAYS AFTER THE VOTE OCCURS by completing and filing this form with the person responsible for recording the minutes of the meeting, who should incorporate the form in the minutes.

#### **APPOINTED OFFICERS:**

Although you must abstain from voting in the situations described above, you otherwise may participate in these matters. However, you must disclose the nature of the conflict before making any attempt to influence the decision, whether orally or in writing and whether made by you or at your direction.

IF YOU INTEND TO MAKE ANY ATTEMPT TO INFLUENCE THE DECISION PRIOR TO THE MEETING AT WHICH THE VOTE WILL BE TAKEN:

• You must complete and file this form (before making any attempt to influence the decision) with the person responsible for recording the minutes of the meeting, who will incorporate the form in the minutes. (Continued on other side)

CE FORM 8B - EFF. 1/2000 PAGE 1

#### **APPOINTED OFFICERS (continued)**

- A copy of the form must be provided immediately to the other members of the agency.
- · The form must be read publicly at the next meeting after the form is filed.

IF YOU MAKE NO ATTEMPT TO INFLUENCE THE DECISION EXCEPT BY DISCUSSION AT THE MEETING:

- You must disclose orally the nature of your conflict in the measure before participating.
- You must complete the form and file it within 15 days after the vote occurs with the person responsible for recording the minutes of the
  meeting, who must incorporate the form in the minutes. A copy of the form must be provided immediately to the other members of the
  agency, and the form must be read publicly at the next meeting after the form is filed.

I,	D	SISCLOSURE OF LOCAL	OFFICER'S INTEREST	
inured to my special private gain or loss; inured to the special gain or loss of my business associate, inured to the special gain or loss of my relative, X inured to the special gain or loss of Urban Design Kilday Studios Whom I am retained; or inured to the special gain or loss of Urban Design Kilday Studios  whom I am retained; or inured to the special gain or loss of Urban Design Kilday Studios  whom I am retained; or inured to the special gain or loss of Urban Design Kilday Studios  whom I am retained; or inured to the special gain or loss of Urban Design Kilday Studios  whom I am retained; or inured to the special gain or loss of Urban Design Kilday Studios  whom I am retained; or inured to the special gain or loss of Urban Design Kilday Studios  whom I am retained; or inured to the special gain or loss of Urban Design Kilday Studios  whom I am retained; or inured to the special gain or loss of Urban Design Kilday Studios  whom I am retained; or inured to the special gain or loss of Urban Design Kilday Studios  whom I am retained; or inured to the special gain or loss of Urban Design Kilday Studios  whom I am retained; or inured to the special gain or loss of Urban Design Kilday Studios  whom I am retained; or inured to the special gain or loss of Urban Design Kilday Studios  whom I am retained; or inured to the special gain or loss of Urban Design Kilday Studios  whom I am retained; or inured to the special	I, Joni Brinkman	, hereby disclose	that on May 28	, 20 _ <del>14</del> :
inured to the special gain or loss of my business associate, inured to the special gain or loss of my relative,  X inured to the special gain or loss of Urban Design Kilday Studios  whom I am retained; or inured to the special gain or loss of	(a) A measure came or will come bef	fore my agency which (check one)		
inured to the special gain or loss of my relative,  inured to the special gain or loss of	inured to my special private g	ain or loss;		
whom I am retained; or inured to the special gain or loss of	inured to the special gain or lo	oss of my business associate,		;
whom I am retained; or inured to the special gain or loss of	inured to the special gain or lo	oss of my relative,		
whom I am retained; or inured to the special gain or loss of	X inured to the special gain or lo	oss of <u>Urban Design Kil</u>	lday Studios	, by
is the parent organization or subsidiary of a principal which has retained me.  (b) The measure before my agency and the nature of my conflicting interest in the measure is as follows:  Exhibit J - Inland Logistic Center Revisions  Exhibit P - RVPD Real Estate Sales Office  Our company recently processed a RVPD application and although the item is County initiated, our firm has been coordinating with staff in regard to the item. Our company is also assisting the property owner in regard to the Inland Logistic Center revisions.				
(b) The measure before my agency and the nature of my conflicting interest in the measure is as follows:  Exhibit J - Inland Logistic Center Revisions  Exhibit P - RVPD Real Estate Sales Office  Our company recently processed a RVPD application and although the item is County initiated, our firm has been coordinating with staff in regard to the item. Our company is also assisting the property owner in regard to the Inland Logistic Center revisions.	inured to the special gain or lo	oss of		, which
Exhibit J - Inland Logistic Center Revisions  Exhibit P - RVPD Real Estate Sales Office  Our company recently processed a RVPD application and although the item is County initiated, our firm has been coordinating with staff in regard to the item. Our company is also assisting the property owner in regard to the Inland Logistic Center revisions.	is the parent organization or s	subsidiary of a principal which has r	retained me.	
Exhibit P - RVPD Real Estate Sales Office Our company recently processed a RVPD application and although the item is County initiated, our firm has been coordinating with staff in regard to the item. Our company is also assisting the property owner in regard to the Inland Logistic Center revisions.	(b) The measure before my agency a	and the nature of my conflicting inte	erest in the measure is as follows:	
Exhibit P - RVPD Real Estate Sales Office Our company recently processed a RVPD application and although the item is County initiated, our firm has been coordinating with staff in regard to the item. Our company is also assisting the property owner in regard to the Inland Logistic Center revisions.	Exhibit J - Inland Logistic (	Center Revisions		
Our company recently processed a RVPD application and although the item is County initiated, our firm has been coordinating with staff in regard to the item. Our company is also assisting the property owner in regard to the Inland Logistic Center revisions.	_			
although the item is County initiated, our firm has been coordinating with staff in regard to the item. Our company is also assisting the property owner in regard to the Inland Logistic Center revisions.				
staff in regard to the item. Our company is also assisting the property owner in regard to the Inland Logistic Center revisions.			vith	
the property owner in regard to the Inland Logistic Center revisions.	•	_		
5-28-18 Son Brinkman	the property owner in re			
5-28-18 Som Brinkman				
Date Filed Signature			1 /	an

NOTICE: UNDER PROVISIONS OF FLORIDA STATUTES §112.317, A FAILURE TO MAKE ANY REQUIRED DISCLOSURE CONSTITUTES GROUNDS FOR AND MAY BE PUNISHED BY ONE OR MORE OF THE FOLLOWING: IMPEACHMENT, REMOVAL OR SUSPENSION FROM OFFICE OR EMPLOYMENT, DEMOTION, REDUCTION IN SALARY, REPRIMAND, OR A CIVIL PENALTY NOT TO EXCEED \$10,000.

#### Part 1. ULDC Art. 3.B.4, Glades Area Overlay (GAO) (page 24 of 229), is hereby amended as follows:

Reason for amendments: [PZ&B] The following revisions to allow additional Type I Waivers are in addition to those previously presented to the LDRAB on May 28, 2014:

- The ULDC establishes minimum and maximum range of parking for Planned Development Districts, also allowing industrial uses to utilize the minimum parking requirements for individual uses. Proposed Waivers would allow additional flexibility (25 percent) for minimum or maximum required industrial parking as needed to accommodate desirable job generating tenants having smaller or larger workforce needs not currently anticipated in County parking standards.
- Allow reductions or elimination of minimum 10 percent side or rear parking spaces for industrial uses. The intent of this Code provision is typically used to address pedestrian walking distances from vehicle parking areas for larger commercial centers that have large numbers of parking spaces. The Waiver accommodates industrial uses that either have limited public or employee access points, special security requirements, or where side and rear facades are primarily utilized for bay door or other transportation related logistics parking or access.
- Allow for larger encroachment of utility easements into landscape buffers (e.g. overlap) where unknown future technology requirements may exceed previously anticipated utility needs.

5

#### Table 3.B.4.F. - Type I Waivers for Industrial Pods

Table	3.B.4.F Type I Waivers for In	dustriai Pods
Article/Table Reference and Title	Maximum Waiver	<u>Criteria</u>
Art. 3.E.1.C.2.h.2), Non Residential Uses [Related to PDD Performance Standards for Parking]; or, Table 6.A.1.B, Minimum Off-Street Parking and Loading Requirements	The minimum or maximum number of parking spaces may be reduced or increased by up to 25 percent, subject to DRO approval of a parking demand study.	<ul> <li>The parking demand study, justification and any supporting documentation shall be submitted in a form established by the Zoning Director;</li> <li>Alternative calculations shall be based on evidence of actual parking demand for similar uses or reliable traffic engineering and planning information; and,</li> <li>A reduction in required parking shall require designation of reserved space or a limitation of uses consistent with the parking demand study.</li> </ul>
Art. 3.E.1.C.2.h.5), Location Non Residential PDDs [Related to PDD Performance Standards for Parking]; Or. Art. 6.A.1.D.2.c, Location of Required Front, Side and Rear Parking	Parking required to be located on the side or rear of a building may be relocated for industrial uses.	<ul> <li>Demonstration that proposed use(s) require limited public or employee access due to special security requirements, or where side or rear facades are primarily utilized for bay door or other transportation logistics parking or access; and,</li> <li>Demonstration that proposed Site Plans and building floor plans provide building entrances within reasonable proximity to any public or employee parking areas.</li> </ul>
Art. 7.D.12 – Landscape in Easements	Landscape buffers may overlap easements by up to 10 feet.	For one of the following scenario's:  Any R-O-W buffer 30 feet in width or greater resulting from use of Art. 3.B.4.F.1.d. Architectural Review; or  Landscape buffers 20 feet in width or greater, upon demonstration that new technology developed after the original utility easement was platted necessitate increased easement width.  Documentation from a licensed landscape architect demonstrating that careful consideration in the selection of planting materials to be used will ensure that all required landscaping is sustainable and will not adversely impact utilities.

6

8 10 13

14 15 16

17 18

Notes:

- Underlined indicates new text.
- Stricken indicates text to be deleted. If being relocated, or partially relocated, destination is noted in bolded brackets [Relocated to: ] or [Partially relocated to: ].
- Italicized indicates relocated text. Source is noted in bolded brackets [Relocated from: ].

U:\Zoning\CODEREV\2014\LDRAB\Meetings\6-25-14 Special Meeting\4 Final Packet\Exh. B - Inland Logistics Center.docx

.... A series of four bolded ellipses indicates language omitted to save space.

# AGRICULTURAL ENCLAVE OVERLAY (AGEO) SUMMARY OF AMENDMENTS

(Updated 6-20-14)

!
2
3
4
5
6

7

9

10

11

12

13

14

15 16

17

18 19

20 21

22

23

28

29

### **ARTICLE 1 - GENERAL PROVISIONS**

Part 1. ULDC Art. 1.I, Definitions and Acronyms (pages 35 and 112 of 119), is hereby amended as follows:

#### Reason for amendments: [Planning, Zoning & Building]

- 1. Requirements related to the Allocation Plan, including Transects, Implementing Principles and Density or Intensity, and Village Center, are being removed from the ULDC.
- These provisions will be retained within the Comprehensive Plan and implemented by Planning staff through the required Agricultural Enclave (AGE) Future Land Use Atlas (FLUA) Conceptual Plan.
- 3. The Allocation Plan was originally developed as an alternative to a singular Traditional Town Development (TTD) Rezoning. Combining Overlay standards, existing TTD Master Plan requirements, and the FLUA Conceptual Plan simplifies the development review process.

#### CHAPTER I DEFINITIONS & ACRONYMS

#### 8 Section 2 Definitions

A. Terms defined herein or referenced in this Article shall have the following meanings:

63. Allocation Plan, AGE — for the purposes of Art. 3, an AGE Allocation Plan means a graphic and informational representation of an AGE FLU amendment Conceptual Plan, used to verify compliance with transect zone acreage, density and intensity requirements. For each development order application for a rezoning, requested or conditional use approval, the AGE Allocation Plan includes the general location or layout of arterials and collector streets, access points, location of proposed uses, Transect Zone requirements for acreage, density and intensity, and any remnant parcels that are located within the boundaries of an AGE, but was not included in the FLU amendment. [Ord. 2010-022]

[Renumber accordingly.]

V. Terms defined herein or referenced Article shall have the following meanings:

17. Village Center, AGE – for the purposes of Art. 3, an AGE Village Center means a TMD or TND Neighborhood Center. [Ord. 2010-022]

[Renumber accordingly.]

Part 2. ULDC Art. 1.I.3, Abbreviations and Acronyms (pages 117 and 119 of 119), is hereby amended as follows:

Reason for amendments: [Planning, Zoning & Building] See Reason 1.

#### 30 CHAPTER I DEFINITIONS & ACRONYMS

31 Section 3 Abbreviations and Acronyms

32 ...

AGE Agricultural Enclave [Ord. 2010-022

AGEO Agricultural Enclave Overlay [Ord. 2010-022]

VC Village Center [Ord. 2010-022]

33 34

35 36 37

> 38 39

> 40

(This space intentionally left blank)

- <u>Underlined</u> indicates <u>new</u> text.
- Stricken indicates text to be deleted. If being relocated, or partially relocated, destination is noted in bolded brackets [Relocated to:] or [Partially relocated to:].
- Italicized indicates relocated text. Source is noted in bolded brackets [Relocated from: ].
- A series of four bolded ellipses indicates language omitted to save space.

# AGRICULTURAL ENCLAVE OVERLAY (AGEO) SUMMARY OF AMENDMENTS

(Updated 6-20-14)

6

7

8 9

10

11

12

13

14

15 16

17

18

19 20

21

22 23

24

25

26 27

28

29

30

31

32

33

34 35

36

37

48

## **ARTICLE 2 – DEVELOPMENT REVIEW PROCEDURES**

Part 3. ULDC Art. 2.A.1.G.3.h.3, Agricultural Enclave Allocation Plan [Related to Other Types of Plans] (page 16 of 88), is hereby amended as follows:

Reason for amendments: [Planning, Zoning & Building] See Reason 1.

CHAPTER A GENERAL

Section 1 Applicability

G. Application Procedures

- 3. Plan Requirements
  - h. Other Types of Plans
    - 3) Agricultural Enclave Allocation Plan

The AGE Allocation Plan shall be required for any Development Order application for a rezoning, requested or conditional use within an AGE, including any related Development Order amendments, but excluding any exempted agricultural uses. Approval of an Allocation Plan by the BCC shall be binding upon the landowners subject to the Development Order, their successors and assignees. required Plans, excluding exempted agricultural uses, shall be consistent with the AGE Allocation Plan. For each development order application for a rezoning, requested or conditional use approval, the AGE Allocation Plan includes the general location or layout of arterials and collector streets, access points, location of proposed uses, Transect Zone requirements for acreage, density and intensity, and any remnant parcels that are located within the boundaries of an AGE, but was not included in the FLU amendment. All subdivisions and plats shall be consistent with the AGE Allocation Plan. The Allocation Plan shall include all land areas located within an AGE and shall be consistent with the Conceptual Plan and New Urbanism Guiding Principles adopted with a Site Specific AGE FLU amendment. [Ord. 2010-<del>022]</del>

a) AGE Preliminary Allocation Plan

The BCC shall approve an AGE Preliminary Allocation Plan for any application for a rezoning. [Ord. 2010-022]

b) AGE Final Allocation Plan

Any application for FSP or FSBP within the AGE shall require the submittal of an AGE Final Allocation Plan for DRO approval. The AGE Final Allocation Plan shall be consistent with the BCC approved AGE Allocation Plan, and all modifications shall be approved by the BCC unless the proposed changes are required to meet conditions of approval or are in accordance with the ULDC, whichever is more restrictive. [Ord. 2010-022]

(This space intentionally left blank.)

- <u>Underlined</u> indicates <u>new</u> text.
- Stricken indicates text to be deleted. If being relocated, or partially relocated, destination is noted in bolded brackets [Relocated to:] or [Partially relocated to:].
- Italicized indicates relocated text. Source is noted in bolded brackets [Relocated from: ].
- A series of four bolded ellipses indicates language omitted to save space.

## AGRICULTURAL ENCLAVE OVERLAY (AGEO) SUMMARY OF AMENDMENTS

(Updated 6-20-14)

ARTICLE 3 – OVERLAYS AND ZONING DISTRICTS

## 2 3 4 5

ULDC Table 3.A.3.C, FLU Designation and Corresponding Planned Development Part 4. Districts and Table 3.A.3.D, TDD Corresponding Land Use (page 18 of 229), is hereby amended as follows:

Reason for amendments: [Planning, Zoning & Building]

- Revisions required recognizing deletion of Allocation Plan. The Traditional Town Development (TTD) is shown as consistent with the Agricultural Enclave (AGE) future land use (FLU) designation A TTD allows for the deleted districts to be developed as Pods, rather than separate Zoning districts.
- 2. Reference to Village Center is no longer applicable, as the AGE Future Land Use Atlas (FLUA) Conceptual Plan will delineate where TMD and MUPD Pods are permitted.
- Additional note added to reference Traditional Town Development (TTD) Table 3.F.5.D which 3. creates vehicle to allow for TND, TMD, MUPD and PUD "Pods" within a larger TTD approval, to help improve understanding of how a TTD functions.

#### **CHAPTER A GENERAL**

#### 8 Section 3

**Zoning District Consistency with the Future Land Use Atlas (FLUA)** 

#### 9 10 11

7

#### C. Planned Development Districts (PDDs)

Any application for a rezoning to a PDD shall correspond to a FLU designation indicated in the table below. [Ord. 2011-016]

12

Table 3.A.3.C - FLU Designation and Corresponding Planned Development Districts (1)

											<u> </u>		
	AGR (2)	RR	AGE	LR1	LR2	LR3	MR5	HR8	HR12	HR18	MLU		
PUD	<b>√</b>	<b>√</b>	<b>√</b> <u>(4)</u>	√	<b>√</b>	V	<b>V</b>	<b>V</b>	<b>√</b>	<b>√</b>	<b>√</b>		

	AGR (1)	RR	<u>AGE</u>	CL	СН	CLO	СНО	IND	INST	CR	MLU	
MUPD			<u>(4)</u>	$\checkmark$	<b>√</b>	<b>√</b>	$\checkmark$	<b>√</b>	<b>√</b>	<b>√</b>	<b>V</b>	$\checkmark$

[Ord. 2008-037] [Ord. 2009-040] [Ord. 2009-040] [2010-005] [Ord. 2010-022]

#### Notes:

A PUD or MUPD Pod may be permitted within a TTD with an AGE FLU designation in accordance with Table

13

#### Table 3.A.3.D - TDD Corresponding Land Use

	AGE	AGR	RR	LR1	LR2	LR3	MR5	HR8	HR12	HR18	MLU	EDC
TND	<b>√</b> (1)			√	√	√	√	√	√	√	√	
TTD	√ <del>(1)</del>			√	$\checkmark$	√	$\sqrt{}$	√	√	√	√	
	AGE	AGR	RR	CL	СН	CLO	CHO	IND	INST	CRE	MLU	EDC
TMD	<mark>↓</mark> (1)			√	√	√	√			√	√	

#### [Ord. 2010-...]

Legend: Check (√) indicates the TDD corresponds to the FLU category. Any application for a rezoning to a TDD shall be to a TDD that corresponds to a FLU designation. [Ord. 2008-037]

A TND or TMD Pod may be permitted within a TTD with an AGE FLU designation in accordance with Table 3.F.5.D. Traditional Town Development Land Use Allocation. A TMD or TND Neighborhood Center shall only be permitted where a Village Center is generally located on an AGE Site Specific FLUA Conceptual Plan.

14 15 16

This space intentionally left blank.

18 19

17

- Underlined indicates new text.
- Stricken indicates text to be deleted. If being relocated, or partially relocated, destination is noted in bolded brackets [Relocated to: ] or [Partially relocated to: ].
- Italicized indicates relocated text. Source is noted in bolded brackets [Relocated from: ].
- .... A series of four bolded ellipses indicates language omitted to save space.

# AGRICULTURAL ENCLAVE OVERLAY (AGEO) SUMMARY OF AMENDMENTS

(Updated 6-20-14)

1 2 3

5

6

7

8 9

10

11

12

13

14

15

16

17 18

19 20

21

22

23

24

25

26

27 28

29 30

31 32

33

34

35

36

37

38

39

40 41

42

43

44 45

46

47

48

49

Part 5. ULDC Art. 3.B, Overlays & Zoning Districts (pages 111 – 115 of 229), is hereby amended as follows:

Reason for amendments: [Planning, Zoning, & Building]

- 1. As outlined in Reason 1, references to an Allocation Plan and related details are being deleted from the ULDC and will be addressed by County Planning Division staff through the Agricultural Enclave (AGE) Future Land Use Atlas (FLUA) Conceptual Plan. In summary, Future Land Use Element (FLUE) Policies 2.2.5-d. through i, establishes the requirements that an AGE FLUA amendment include a Conceptual Plan and Implementing Principles that demonstrate compliance with F.S. 163.3162(4), by establishing the mix of land uses, range of densities and intensities, location and minimum/maximum acreages for Transects and other binding standards.
- Consolidate references to Urban/Suburban (U/S) Tier previously established in Ord. 2010-022 under "Applicability" to improve ease of use and better reflect F.S. and Plan requirements for an agricultural enclave.

#### CHAPTER B OVERLAYS

#### Section 17 Agricultural Enclave Overlay (AGEO)

#### A. Purpose and Intent

These regulations are intended to provide supplemental standards for AGE specific PUD, TDD and PO districts applications development within an Agricultural Enclave (AGE), as necessary to ensure compliance with related goals, policies and objectives of the Plan, and F.S. 163.3162, and a Site Specific AGE FLU amendment. The AGE must include appropriate new urbanism concepts to achieve clustering, mixed use development, the creation of rural village and city centers, and the transfer of development rights within the boundaries of an AGE. The Plan allows for an AGE to be rezoned as a TTD as contained in This is accomplished by use of Art. 3.F.5, Traditional Town Development (TTD), and an AGE Future Land Use Atlas (FLUA) amendment Conceptual Plan, which establishes Natural, Suburban and Urban Transects within an AGE or developed as a single, or series of, Development Orders.

#### **BC**. Applicability

The provisions of the AGEO shall apply to any application for a rezoning for property located within an AGE. Properties with an AGE FLU designation, may only be rezoned to a TDD, PUD or PO district.

### 1. <u>Tier Requirements</u>

The Urban/Suburban Tier Requirements of the ULDC shall apply within the Urban and Suburban Transects, unless stated otherwise.

#### **CB**. Boundaries

The boundaries of the an AGEO shall be consistent with a an AGE Site Specific  $FLU\underline{A}$  amendment. [Ord. 2010-022]

**Reason for amendments:** [Planning, Zoning, & Building] Clarify requirements to incorporate AGE FLUA Conceptual Plan into all applicable Zoning Plans.

#### D. Development Review Procedures

Any application for a Development Order for a rezoning, conditional or requested use approval, or Development Order Amendment, within an AGEO shall be consistent with a AGE FLUA amendment Conceptual Plan:

#### 1. Master Plan and Regulating Plan

The Master Plan and Regulating Plan, or Design Standards Alternative, shall include the following information from the AGE FLUA Conceptual Plan:

- a. The location and boundaries of the transect zones;
- b. Allocation and range of density and intensity;
- c. General location of all civic sites and a summary chart for required or additional civic acreages;
- <u>d.</u> General location of existing or proposed arterials, thoroughfares and collector streets, and access points for each Pod; and,
- e. Any applicable Implementing Principles.

#### 2. Final Site or Subdivision Plan

A FSP or FSBP for a TND, PUD, TMD, MUPD or Requested Use, shall include graphic and tabular details as required above for Master Plans and Regulating Plans.

- Underlined indicates new text.
- Stricken indicates text to be deleted. If being relocated, or partially relocated, destination is noted in bolded brackets [Relocated to:] or [Partially relocated to:].
- Italicized indicates relocated text. Source is noted in bolded brackets [Relocated from: ].
- .... A series of four bolded ellipses indicates language omitted to save space.

# AGRICULTURAL ENCLAVE OVERLAY (AGEO) SUMMARY OF AMENDMENTS

(Updated 6-20-14)

## 1

#### Reason for amendments: [Planning, Zoning, & Building]

- 1. Revised for consistency with proposed amendments Comprehensive Plan Policies allowing for additional uses within an Employment Center of an Agricultural Enclave.
- 2. Relocate and consolidate previously established AGEO provisions allowing for continuation of agricultural activities and development of governmental uses.
- 3. Recognize FLUE requirements for an AGE Natural Transect, and that any permitted uses and related development will be established within the AGE FLUA Conceptual Plan.

2 3 4

5

6 7 8

9

10

11 12

13

14 15

16 17

18

19 20

21

22

23 24 25

26 27

28

29 30

31 32

33

34 35

36 37

38

39

40

41 42

43 44

45

46

47

48

49

50 51

52 53

54 55

56

57

## E. Use Regulations and Standards

#### 1. AGE FLUA Conceptual Plan Transects

#### a. Urban and Suburban Transects

All uses within the Urban or Suburban Transects shall be located within and in accordance with the standards applicable to a TMD, TND, MUPD or PUD Pod, as designed on the Master Plan, unless stated otherwise herein or in the AGE FLUA Conceptual Plan.

#### b. Natural Transect Uses and Standards

Any uses permitted within the Natural Transect shall be developed in accordance with the FLUA Conceptual Plan.

#### 2. Economic Development Center (EDC)

An MUPD Pod developed as a TTD Economic Development Center may include a College or University subject to approval as a Requested Use. Additional commercial uses that support employees and students may be permitted in accordance with a FLUA Conceptual Plan.

#### 3. Agricultural Uses

Existing agricultural areas having an agricultural classification by the Property Appraiser at time of rezoning to a TTD shall be permitted to continue or expand, in accordance with the standards for the AR district, unless inconsistent with the FLUA Conceptual Plan.

#### 4. Government and Civic Uses

All government and civic uses owned and operated by a government entity may be permitted to utilize the standards established for the Public Ownership district in Table 3.D.1.B.3, Property Development Regulations, and Table 4.A.3.A, Use Matrix, unless inconsistent with the FLUA Conceptual Plan or a Master Plan.

#### **D.** Allocation Plan Requirements

Any application for a Development Order for a rezoning, conditional or requested use approval, or Development Order Amendment, within an AGEO shall be consistent with an AGE Site Specific FLU amendment Conceptual Plan. The Conceptual Plan shall govern future development. Any interpretation of the Conceptual Plan shall be made by the Planning Director. The first applicant for a Development Order subject to the AGEO shall prepare the Allocation Plan in a form established by the Zoning Director. Subsequent submittals shall include all previous approvals and any concurrent applications. The AGE Allocation Plan shall include the following to ensure compliance with an AGE Site Specific FLU Amendment. [Ord. 2010-022]

- 1. The location and boundaries of the Natural, Rural and Suburban Transects;
- 2. An allocation chart delineating the percentages of Transect Zone acreages, range of density and intensity for the overall AGE and each Development Order for: a rezoning, conditional or requested use, or DOA; [Ord. 2010-022]
- 3. General location of all civic sites and a summary chart for required or additional civic acreages; [Ord. 2010-022]
- 4. General location of existing or proposed arterials, thoroughfares and collector streets; [Ord. 2010-022]
- 5. Location and description of any remnant parcels located within the overall boundaries of the AGE not included in the Site Specific FLU amendment; [Ord. 2010-022]
- 6. The following information shall be required for individual Development Orders for rezoning, conditional or requested uses, or DOAs, as applicable: **[Ord. 2010-022]** 
  - a. Density or intensity; [Ord. 2010-022]
  - b. Location of all internal and external access points; [Ord. 2010-022]
  - c. Identification of Suburban Transect Sub-zones. [Ord. 2010-022]
  - d. Identification of Natural Transect areas approved as part of an Interconnected System.

    [Ord. 2010-022]

#### E. AGE Transects

The AGE requires the use of a series of Transect Zones that serve to cluster density, promote a variety of neighborhoods and housing types, and to act as transition areas between development within the AGE and adjacent existing neighborhoods and existing or proposed arterials and collector streets. [Ord. 2010-022]

- <u>Underlined</u> indicates <u>new</u> text.
- Stricken indicates text to be deleted. If being relocated, or partially relocated, destination is noted in bolded brackets [Relocated to:] or [Partially relocated to:].
- Italicized indicates relocated text. Source is noted in bolded brackets [Relocated from: ].
- A series of four bolded ellipses indicates language omitted to save space.

10

11

12 13 14

15 16

17 18

19

20

21 22

23

24

36

#### **EXHIBIT C**

# AGRICULTURAL ENCLAVE OVERLAY (AGEO) SUMMARY OF AMENDMENTS

(Updated 6-20-14)

#### 1. Density and Intensity

An AGE allows for the transfer of density between Transect Zones, and only allows for the use of density within the Rural and Suburban Transects. The limits for non-residential intensity shall not apply to civic or institutional uses where permitted by the applicable Zoning district. Minimum and maximum acreage, density and intensity shall be within the ranges permitted in the AGE Transect Zone Allocation Requirements table below, or in accordance with the AGE Site Specific FLUA where more restrictive. [Ord. 2010-022]

**Table 3.B.17.E - AGE Transect Zone Allocation Requirements** 

	Total A	GE Acreage	Density	Density			
Transect	Min	Max	Min	Max	Min Max		
Natural Natural	<del>40%</del>	-	Prohibited	Prohibited			
Rural	<del>20%</del>	<del>25%</del>	1 unit/20 acres	1 unit/2 acres	<del>(2)</del>		
<del>Suburban</del>	_	<del>40%</del>	1 unit/2 acres	6 units/acre			
Neighborhood Edge Zone		<del>20%</del>	1 unit/2 acres	1 unit/acre	<del>(2)</del>		
Neighborhood General Zone		<del>30%</del>	1 unit/acre	3 unit/acre			
Neighborhood Center Zone		10%	4ita/a.a.a. (4)				
Village Center		10%	4 units/acre (4)	-	<del>(3)</del>		

#### [Ord. 2010-022]

#### Notes:

- Minimum and maximum intensity shall apply to any square footage located within a Village Center, but shall not apply to public or civic uses, or equestrian related uses where permitted by this Overlay and located in areas outside of a Village Center.
- Commercial uses shall be limited to Village Centers approved as part of a Site Specific FLU Amendment, or equestrian centers and accessory commercial recreation facilities associated with equestrian facilities.
- Shall be in the form of a TMD or TND neighborhood center where permitted by a Site Specific FLL amendment.
- I. Shall include a minimum of 20 percent of the total units permitted within an AGE.

#### 2. Natural Transect

The Natural Transect shall be comprised of active and passive recreation uses, pastures and uses including agriculture, preservation, conservation, wetlands, greenways, landscaping, landscape buffers, water management tracts and well-fields. [Ord. 2010-022]

#### a. Interconnected System

All areas classified as Natural Transect shall be physically linked and used to define and connect different neighborhoods and zones. Where applicable, Natural Transects shall be interconnected by the use of pedestrian pathways, bike lanes or equestrian trails, [Ord. 2010-022]

#### b. Location

The Natural Transect is required along the outermost perimeter of an AGEO and the Rural Parkway. The Natural Transect may also be located within neighborhoods where developed as part of the Interconnected System. In order to be classified as Natural Transect, the width shall be pursuant to Table AGE Transect Zone, Natural Transect Width Requirements. Variances shall be prohibited from this Table. [Ord. 2010-022]

This space intentionally left blank.

- <u>Underlined</u> indicates <u>new</u> text.
- Stricken indicates text to be deleted. If being relocated, or partially relocated, destination is noted in bolded brackets [Relocated to:] or [Partially relocated to:].
- Italicized indicates relocated text. Source is noted in bolded brackets [Relocated from: ].
- A series of four bolded ellipses indicates language omitted to save space.

4

6

7

8

9

11 12

13 14

15

16

17

18

19

20 21

22

23 24

25

26

27 28

29

30 31

32

33

34

35 36

37

38

39

40

41

42

# AGRICULTURAL ENCLAVE OVERLAY (AGEO) SUMMARY OF AMENDMENTS

(Updated 6-20-14)

## Table 3.B.17.E AGE Transect Zone, Natural Transect Width Requirements

red diremente											
Natural Transect	Minimum Width										
AGEO Perimeter Boundary	100 feet (1)										
	50 feet measured from the edge of the ultimate R-O-W which shall include a pedestrian pathway, bike lane or equestrian trail (2)(3)(4)										
Landscaping, Landscape Buffer adjacent to streets other than identified above	30 feet which shall include pedestrian pathway, bike lane or equestrian trail (3)(4)										
Recreation	75 feet by 100 feet in length										
Agriculture, Conservation, Greenways, Pastures, Preservation, Wetlands, Water Management Tracts Well fields											
[Ord. 2010-022]											
Notes:											
Rural Parkways are identified b     A minimum of eight feet in widtrail, or a minimum of 15 feecombined.	Except where indicated pursuant to the Site Specific FLU Amendment Conceptual Plan Rural Parkways are identified by the Transportation Element of the Plan A minimum of eight feet in width for a single pedestrian pathway, bike lane or equestrian trail, or a minimum of 15 feet in width where a pedestrian pathway or bike lane is										
	n the Natural Transect, except for any unimproved portions ent for non-vehicular pathways.										

#### c. Overlap of Landscape Buffers

A required perimeter landscape buffer tract may be located within the Natural Transect, subject to all of the following: [Ord. 2010-022]

- 1) The Natural Transect is included within the Development Order and shall be dedicated to either a special district, other government agency or the Master Property Owners' Association pursuant to Art.5.F.1.B.2, AG Enclave (AGE) for the affected area; [Ord. 2010-022]
- 2) No reductions to required plant material is requested unless approved as part of an ALP; and, [Ord. 2010-022]
- 3) Required landscape materials shall be located between development areas and any pedestrian pathways, bike paths, equestrian trails, or other similar use areas. [Ord. 2010-022]

#### 3. Rural Transect

The Rural Transect shall consist of sparsely settled lands including agricultural uses and equestrian estates. Equestrian centers and accessory commercial recreation facilities for use by residents of the AGE shall be permitted. [Ord. 2010-022]

#### a. Development Pattern

The following development pattern is encouraged in the Rural Transect: Provision of large lot configurations at the edge/perimeter of the Rural Transect where adjacent to the Natural Transect, with a transition to progressively smaller lot sizes concentrated around an identifiable centralized open space, Village Center, or other equestrian/agricultural use. [Ord. 2010-022]

#### b. Civic

Civic and institutional uses shall be limited to public civic and institutional, and equestrian use only. [Ord. 2010-022]

#### c. Recreation

Active recreation uses may include equestrian centers or related equestrian facilities. Equestrian uses shall be permitted in a TND or PUD in accordance with the Civic and AGR/P pod uses permitted in Table 3.E.1.B, PDD Use Matrix. [Ord. 2010-022]

#### d. Village Centers

Any commercial uses shall be located in a Village Center, unless specified otherwise herein. Village Centers may be permitted in accordance with an AGE FLUA Conceptual Plan where developed as a TMD or TND Neighborhood Center. [Ord. 2010-022]

#### 4. Sub-urban Transect

The Suburban Transect consists of low to medium density residential areas with some potential for the mixing of uses. [Ord. 2010-022]

#### a. Development Pattern

Clustering shall be established through the use of Sub-zones to achieve consistency with an AGE Site Specific FLUA Conceptual Plan. [Ord. 2010-022]

#### b. Sub-Zones

- Underlined indicates new text.
- Stricken indicates text to be deleted. If being relocated, or partially relocated, destination is noted in bolded brackets [Relocated to:] or [Partially relocated to:].
- Italicized indicates relocated text. Source is noted in bolded brackets [Relocated from: ].
- A series of four bolded ellipses indicates language omitted to save space.

# AGRICULTURAL ENCLAVE OVERLAY (AGEO) SUMMARY OF AMENDMENTS

(Updated 6-20-14)

#### 1) Neighborhood Edge Zone

The Neighborhood Edge Zone allows for lower density large lot residential uses and shall be located along the outer perimeter of the Suburban Transect in accordance with the development pattern requirements above. The Neighborhood Edge Zone may abut the Natural Transect, Rural Transect, Neighborhood General Zone or Neighborhood Center Zone. [Ord. 2010-022]

#### 2) Neighborhood General Zone

The Neighborhood General Zone allows for single-family residential uses, but may also include small scale public and civic uses where appropriate. The Neighborhood General Zone may abut the Natural Transect, Rural Transect, Neighborhood Edge Zone or Neighborhood Center Zone. [Ord. 2010-022]

#### 3) Neighborhood Center Zone

The Neighborhood Center Zone allows for the clustering of all residential uses, mixed use and public and civic uses, and shall be pedestrian friendly, incorporating residential uses integrated in mixed use buildings which front usable open space areas accessible to the public. The Neighborhood Center Zone may abut the Neighborhood General Zone, Natural Transect where it consists of a Rural Parkway, or arterial streets.

#### a) Village Center

All commercial uses shall be located in a Village Center, unless specified otherwise herein. A pertion of the Neighborhood Center Zone may be designed as a Village Center. The Village Center shall be approved as a TMD or TND Neighborhood Center that incorporates some residential uses in mixed use buildings. [Ord. 2010-022]

#### 5. Design Standards

An AGE Development Order for a rezoning shall comply with the following: [Ord. 2010-022]

#### a. Neighborhood Design

Neighborhoods within the Suburban Transect shall be based on a street design that fosters alternative modes of transportation such as pedestrian pathways, bike lanes or equestrian trails. A minimum of 51 percent of residential units within the General Zone shall be located within a ½ mile radius of centrally located usable open space areas. Residential units within the Neighborhood Center Zone shall be located within a ¼ mile radius of commercial, mixed use, public spaces or schools. [Ord. 2010-022]

#### b. Internal Street Network

#### 1) General

The Suburban Transect shall be developed with enhanced connectivity between neighborhoods, schools, civic uses, and commercial uses where appropriate. Streets shall be configured to provide efficient circulation systems for pedestrians, non-motorized vehicles and motorists, and serve to functionally integrate uses in each Sub-Zone. [Ord. 2010-022]

### 2) Dead-End Streets or Cul-de-Sacs

The use of dead-end streets or cul-de-sacs within a PUD in the Suburban General Zone shall be limited to a maximum of 50 percent of all local streets, of which 40 percent shall be permitted by right and an additional ten percent shall only be permitted when in compliance with the standards of Art. 3.E.1.C.2.a.5)b) (1) and (2). [Ord. 2010-022]

#### c. Recreation

Recreational amenities shall be required in accordance with the applicable Zoning standards for the district. A range of parks should be distributed within or near each neighborhood. [Ord. 2010-022]

#### d. Storm-water Management

The storm-water management system shall be designed to provide connectivity with the linked open space network and buffers where appropriate. [Ord. 2010-022]

#### e. Compatibility Buffers

Compatibility buffers shall not be required between PUDs or TDDs within the AGEO. [Ord. 2010-022]

#### f. Required Civic Location

Minimum civic area required for PUDs or TDDs may be relocated outside of the boundaries of a specific Development Order to central areas within the AGE where designated on the AGE Conceptual Plan and approved by the BCC. [Ord. 2010-022]

This space intentionally left blank.

- <u>Underlined</u> indicates <u>new</u> text.
- Stricken indicates text to be deleted. If being relocated, or partially relocated, destination is noted in bolded brackets [Relocated to:] or [Partially relocated to:].
- Italicized indicates relocated text. Source is noted in bolded brackets [Relocated from: ].
- A series of four bolded ellipses indicates language omitted to save space.

## AGRICULTURAL ENCLAVE OVERLAY (AGEO) SUMMARY OF AMENDMENTS

(Updated 6-20-14)

## 1

#### Reason for amendments: [Planning, Zoning & Building]

- Establish additional standards for a Traditional Town Development (TTD) to recognize the special requirements of an Agricultural Enclave.
- Relocate existing standards that recognize that minimum civic area required for individual 2. development Pods may be consolidated to better address public facilities such as fire stations or parks, that may be required to serve future residents.
- Establish that Rural standards for Collectors shall be used for any Planned or Non-planned Collector roads within an AGE TTD, while also prohibiting them within individual TMD or TND pods which are required to establish a pedestrian friendly street network.

#### 2 3 4

5

6 7

8

9

10 11

12 13

14

15

16

17

18

19 20

21

22

23 24

25

26 27

28

29

30

31 32

## F. Traditional Town Development (TTD) Exceptions

Exceptions from the requirements of Art. 3.F, Traditional Development Districts (TDDs) may be permitted or required for an AGE TTD, in accordance with the following:

#### 1. Required Civic Locations

Minimum civic area required for PUDs or TDDs may be relocated outside of the boundaries of a specific Pod to central areas within the AGE where designated on the AGE Conceptual Plan. [Ord. 2010-022]

<u>Traditional Neighborhood Center (TND) Land Use Mix</u>
An AGE TND shall comply with Table 3.F.3.C, TND Land Use Mix, except that the maximum percentage permitted for single family homes may be increased to 100 percent, and the minimum multi-family or townhouse requirement may be reduced to zero, if consistent with the AGE FLUA Conceptual Plan.

#### **Rural Collector Street Standards**

Collector streets providing connectivity between TNDs, PUDs and Arterials or other streets outside of the AGE TTD, shall apply the Plan and Non-Plan Roadway Collector Standards for the Rural Tier as indicated in Table 3.F.2.A, TDD Street Design Standards by Tier (and related Figures), subject to the following:

- Rural Collectors shall only be permitted along the perimeter of TMD or TND Pods;
- Maximum number of travel lanes may be increased from two to four if required by PBC **Engineering**;
- Medians of up to 30 feet in width may be permitted;
- An additional six foot wide bicycle lane may be permitted; and,
- Overall R-O-W width may be increased to accommodate the above.

## **TMD Maximum Single Tenant Frontage**

The maximum frontage per single tenant permitted within a TMD Pod may be increased in accordance with the exception permitted for the AGR Tier in Art. 3.F.4.D.1.c.4), Maximum Frontage Per Single Tenant.

#### **TTD Landscape Buffer**

A minimum 50 foot wide Type 3 Incompatibility Buffer shall not be required around the perimeter of an AGE TTD if an alternative buffer is approved as part of a FLUA Conceptual Plan.

34 35 36

37 38

39

40

42

44

33

#### Part 6. ULDC Art. 3.C.1.C.1.d, Agricultural Enclave (AGE) [Related to AR, Agriculture Residential District] (pages 120 of 229), is hereby amended as follows:

Reason for amendments: [Planning, Zoning & Building] No longer required with deletion of Allocation Plan option. Similar language established within Agricultural Enclave Overlay (AGEO) to address need to recognize existing agricultural uses within an AGE Traditional Town Development.

## 41

#### **CHAPTER C** STANDARD DISTRICTS

#### Section 1 43 General

#### C. Residential Districts

1. AR, Agriculture Residential District

45 46 47

#### **Agricultural Enclave (AGE)**

The AR district shall be consistent with the AGE FLU designation for purposes of allowing existing bona-fide agricultural uses to continue or expand, or for new bona-fide agricultural uses.

50 51 52

48 49

- Underlined indicates new text.
- Stricken indicates text to be deleted. If being relocated, or partially relocated, destination is noted in bolded brackets [Relocated to: ] or [Partially relocated to: ].
- Italicized indicates relocated text. Source is noted in bolded brackets [Relocated from: ].
- .... A series of four bolded ellipses indicates language omitted to save space.

# AGRICULTURAL ENCLAVE OVERLAY (AGEO) SUMMARY OF AMENDMENTS

(Updated 6-20-14)

Part 7. ULDC Table. 3.E.1.B, PUD Density (pages 139 of 229), are hereby amended as follows:

**Reason for amendments:** [PZ&B] Simplify reference to Agricutural Enclave (AGE) Future Land Use Atlast (FLUA) Conceptual Plan.

3

1

#### Table 3.E.1.B - PUD Density

	AGR	RR	AGE	LR1	LR2	LR3	MR5	HR8	HR12	HR18		
MIN	0.5 du/ac	(1)	(2)	0.5 du/ac	1 du/ac	2 du/ac	3 du/ac	5 du/ac	5 du/ac	5 du/ac		
MAX	1 du/ac	(2)	(3)	1 du/ac	2 du/ac	3 du/ac	5 du/ac	8 du/ac	12 du/ac	18 du/ac		
[Ord. 200	[Ord. 2006-004] [Ord. 2010-022]											
Minter												

Notes:

- The minimum density in the RR FLU designation for a PUD are as follows: RR20 0.5 unit/20 acres; RR10 0.5 unit/10 acres; RR5 - 0.5 unit/5 acres; RR2.5 - 0.5 unit/2.5acres.
- The maximum density in the RR FLU designations for a PUD are as follows: RR20 1 unit/20 acres; RR10 1 unit/10 acres; RR5 1 unit/5 acres; RR2.5 1 unit/2.5acres.
- Minimum and maximum density shall be in accordance with the specified Transect Zone and Sub-area of the AGE Site Specific FLUA Conceptual Plan.

5 6

7

8

9

10

11

12

13

14 15

16

17

18

19 20

21 22

23

24

## Part 8. ULDC Art. 3.E.2.H, Agricultural Enclave (AGE) PUD, [related to Planned Development Districts] (pages 170 - 171 of 229), is hereby amended as follows:

**Reason for amendments:** [PZ&B] These standards are no longer necessary with the deletion of the Allocation Plan option.

#### Section 2 Planned Unit Development (PUD)

#### H. Agricultural Enclave (AGE) PUD

An AGE PUD shall comply with the additional development standards of Art. 3.B.17, Agricultural Enclave Overlay (AGEO). [Ord. 2010-022]

1. Notice to Property Owners

At the time of submitting the Zoning application for a Development Order, the applicant shall notify all landowners of the undeveloped property within the AGEO that is not subject to the Development Order, and all Property Owners' Association(s) of the developed parcels within the AGEO, subject to the following requirements: [Ord. 2010-022]

- a. The Notice shall describe the applicant's request for a Development Order; [Ord. 2010-022]
- b. The list of landowners and Property Owners' Association(s) shall be pursuant to the latest PBC Property Appraisal list; [Ord. 2010-022]
- c. The Notice shall be sent to the landowners and Property Owners' Association(s) by certified mail within ten days of filing its applications; and, [Ord. 2010-022]
- d. The applicant shall provide to the Zoning Division a copy of the Notice and writter confirmation the Notice requirements have been satisfied. [Ord. 2010-022]

29

30

31

32

33

34

35

36 37

38 39

40

## Part 9. ULDC Art. 3.F.1.C, Review and Approval Process [Related to Traditional Development Districts] (page 192 of 229), is hereby amended as follows:

**Reason for amendments:** [Planning, Zoning and Building] Traditional Town Development (TTD) Table 3.F.5.D establishes that a TND, TMD, MUPD or PUD is permitted as a Pod within where designated on a TTD Master Plan. This amendment re-affirms that approval of a Preliminary Site Plan is still required for a TMD, MUPD or Requested use, for consistency with Art. 2.A.1.G.3.e.1), Preliminary Site Plan.

### CHAPTER F TRADITIONAL DEVELOPMENT DISTRICTS (TDDs)

#### Section 1 General Provisions for TDDs

#### C. Review and Approval Process

All development within TDDs are subject to the review and approval procedures that apply to planned developments; see Article 3.E, PLANNED DEVELOPMENT DISTRICTS (PDDS).

1. Traditional Town Development (TTD) Required Plan Options

The BCC may approve a Preliminary Master Plan for a TTD, including TMD, MUPD, TND and PUD Pods, and Requested Uses, without concurrent submittal of Preliminary Site Plans or Subdivision Plans. The BCC shall approve a Preliminary Site Plan for a TMD, MUPD and any Requested Uses prior to Final Site Plan approval. Preliminary Site Plan or Subdivision

- <u>Underlined</u> indicates <u>new</u> text.
- Stricken indicates text to be deleted. If being relocated, or partially relocated, destination is noted in bolded brackets [Relocated to:] or [Partially relocated to:].
- Italicized indicates relocated text. Source is noted in bolded brackets [Relocated from: ].
- A series of four bolded ellipses indicates language omitted to save space.

## AGRICULTURAL ENCLAVE OVERLAY (AGEO) SUMMARY OF AMENDMENTS

(Updated 6-20-14)

Plan approval shall not be required for a TND or PUD Pod, unless the applicant is requested Waivers or other standard requiring BCC approval.

3 4 5

2

ULDC Art. 3.F.1.F, Use Regulations [Related to Traditional Development Districts] Part 10. (pages 192 – 193 of 229), is hereby amended as follows:

6

#### Reason for amendments: [Planning, Zoning and Building]

- 1. Reference term "pod" as to ackowledge Traditional Town Development (TTD) Table 3.F.5.D which establishes "Land Use Allocations" by designating TMD, TND, PUD or MUPD "Pods" within a TTD.
- A hotel is not currently permitted within a Traditional Marketplace Development (TMD); however, this would be an acceptable use within a TMD.

#### TRADITIONAL DEVELOPMENT DISTRICTS (TDDs) **CHAPTER F**

#### 9 Section 1 **General Provisions for TDDs**

10 11 12

13

14

8

#### F. Use Regulations

Uses permitted in a TDD shall be according to the land use zone Zoning district, or Pod designation on the Master Plan master plan approved by the DRO, or the land use designation of the TDD, whichever is applicable. Uses may be further limited by the development order, concurrency reservation, or other applicable requirement. [Ord. 2005 - 002]

15 16

Table 3.F.1.F - Traditional Development Permitted Use Schedule (Continued)

District			TND				TMD				N
Tier		Urban/Suburban	(U/S)	Exurban/Rural			U/S	Ex/	Α	GR	0
Land Use Pod Zone	Res	Neighborhood Center (NC)	Open Space/ Rec	Res	N/C	Open Space/ Rec		Rural	Dev	Preserve	E S
			Commer	cial Use	es						
<u>Hotel</u>							<u>R</u>				<u>72</u>
											1

[Ord. 2005-002] [Ord. 2005-041] [Ord. 2006-036] [Ord. 2007-001] [Ord. 2008-037][Ord. 2009-040] [Ord. 2010-005] [Ord. 2010-022] [Ord. 2011-016] [Ord. 2012-027] [Ord. 2013-001]

Permitted by right.

- Notes:
  P F
  D F
  S F
  R F Permitted subject to approval by the DRO.
- Permitted in the district only if approved by Special Permit.
  - Requested Use.

17 18

#### Part 11. ULDC Art. 3.F.2.A.b, Block Structure [Related to Traditional Development Districts] (pages 196-197 of 229), is hereby amended as follows:

19 20 21

22

24

#### Reason for amendments: [Planning, Zoning and Building]

- Since the adoption of the original block standards for Traditional Development Districts (TDDs) the County has added perimeter block standards to other similar form based walkable development standards. This allows for greater design flexibility and provides for simpler method of determing compliance with required block standards.
- 2. Establish average and maximum block perimeters consistent with industry trends and numerous publications on the subject, while retaining a minimum block perimeter to ensure that each block establishes a minimum functionality within the overall block structure.
- Retain and expand existing minimum block face standards to address perimeter lots that may back up to drainage/lake tracts, streets outside of the development or Pod, or other open space amenity. This ensures that pedestrian network requirements are addressed while allowing for increased design flexibility.

#### **CHAPTER F** TRADITIONAL DEVELOPMENT DISTRICTS (TDDs)

#### Section 2 **General Standards** 23

#### A. Applicability

1. Streets, Sidewalks, and Alleys

- Underlined indicates new text.
- Stricken indicates text to be deleted. If being relocated, or partially relocated, destination is noted in bolded brackets [Relocated to: ] or [Partially relocated to: ].
- Italicized indicates relocated text. Source is noted in bolded brackets [Relocated from: ].
- .... A series of four bolded ellipses indicates language omitted to save space.

# AGRICULTURAL ENCLAVE OVERLAY (AGEO) SUMMARY OF AMENDMENTS

(Updated 6-20-14)

#### b. Block Structure

To ensure compact, contiguous development and to facilitate connectivity and pedestrian accessibility, the layout of streets and alleys shall conform to the following standards.

- 1) Minimum Length of a Block 160 feet
- Maximum Length of a Block 660 feet. Up to 750 feet with pedestrian pass-thru. [Ord. 2005 - 002]

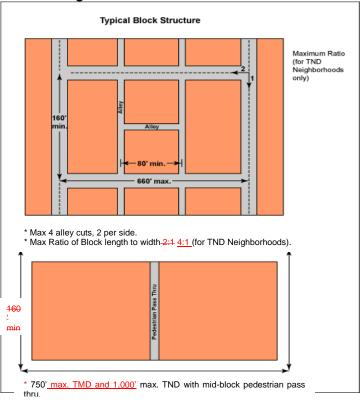
**Table 3.F.2.A - Block Dimension Requirements** 

Table on 121/1 Block Billionelle Requirements				
	Maximum Length of Block			
No Pedestrian Pass Through	660 <u>ft.</u>			
With Pedestrian Pass Through	750 <u>ft. (1)</u>			
	Maximum Block Perimeter (2)			
	Minimum Average Maximum			
Traditional Marketplace Development (TMD) Traditional Neighborhood Development (TND)	<u>500 ft.</u>	<u>1,200 – 1,500</u> 1,500 – 1,800 ft.	<u>2,500 ft.</u>	
		<u> </u>	<u> </u>	

#### Notes:

- The maximum block face within a TND district or Pod may be increased to up to 1,000 ft. subject to the following:
  - following:
    Pedestrian pass through shall be a minimum of 50 feet in width, and comply with the TND requirements
    for Neighborhood Parks;
  - Pedestrian pass through shall interconnect with other pedestrian pass through or streets to provide enhanced interconnectivity between the outer edges of each TND and a required Neighborhood Center; and.
- 2. Parcels located along the perimeter of a TDD may be exempt from the block perimeter requirements where a TMD or TND district or Pod abuts open space, roads external to the development or Pod, or where DEPW requirements preclude vehicular access points necessary to complete the block structure.

Figure 3.F.2.A - TDD Block Structure



[Ord. 2005-002]

Part 12. ULDC Art. 3.F.2.A.1.b, Block Structure [Related to Traditional Development Districts] (pages 196-197 of 229), is hereby amended as follows:

### Reason for amendments: [Planning, Zoning and Building]

- 1. Correct glitch in Table 3.F.2.A from TTD to TDD, as properly noted immediately above in Art. 3.F.2.A.1.c), Street Design.
- 2. Recognize that required 15 foot sidewalk pathways (one per side of street) is considered to be

#### Notes:

10 11

12

13 14

- <u>Underlined</u> indicates <u>new</u> text.
- Stricken indicates text to be deleted. If being relocated, or partially relocated, destination is noted in bolded brackets [Relocated to:] or [Partially relocated to:].
- Italicized indicates relocated text. Source is noted in bolded brackets [Relocated from: ].
- .... A series of four bolded ellipses indicates language omitted to save space.

9

# AGRICULTURAL ENCLAVE OVERLAY (AGEO) SUMMARY OF AMENDMENTS

(Updated 6-20-14)

located within the R-O-W.

#### CHAPTER F TRADITIONAL DEVELOPMENT DISTRICTS (TDDs)

#### Section 2 General Standards

#### A. Applicability

- 1. Streets, Sidewalks, and Alleys
  - c. Streets

#### 1) Street Design

Public streets shall conform to the standards in Table 3.F.2.A, TDD Street Design Standards by Tier.

Table 3.F.2.A - TTD TDD Street Design Standards by Tier (1)

Type of Street		Travel I Number		Curb & Gutter	Parking Lane (2)	Bicycle Lane	Utility Corridor	Sidewalk Pathway	Private Utility Easement (3)
All Tiers									
Commercial Street	42 <u>- 72</u> ft. <u>(4)</u>	2	11 ft.	2 ft.	8 ft. (both sides)	No	27 ft.	15 ft. (4)	No

#### U/S Tier

#### [Ord. 2005-002] [Ord. 2008-003]

#### Notes:

- Unless otherwise stated herein, exceptions to dimensions shall only be permitted to accommodate turn lanes at the perimeter of a TMD, TND or TTD for turn lanes required by the PBC Engineering Department, or for roundabouts or other traffic calming measures typically associated with a TDD. This exception shall not be permitted for divider medians. [Ord. 2008-003]
- 2. Parking lane dimensions include the curb and gutter dimensions. [Ord. 2008-003]
- 3. Easements may be collocated with alleys. [Ord. 2008-003]
- 4. Includes a minimum ten-foot wide pedestrian sidewalk that may be reduced for arcades, and a minimum five foot wide strip for street trees and street lights. This dimension may be increased by up to ten feet in width (for a total of 20 feet) to accommodate outdoor dining areas, or larger street tree and street light areas. [Ord. 2008-003]

#### 10 11

2

3

4 5

6

7

8

9

## Part 13. ULDC Art. 3.F.2.A.1.f.2)a), Street Lighting [Related to Traditional Development Districts] (pages 204-205 of 229), is hereby amended as follows:

#### 12 13 14

15

16

17

18

19

20

21 22

23 24

25

26

27

28 29

#### Reason for amendments: [Planning, Zoning and Building]

- 1. Apply Rural and Exurban standards for shielded street lighting to an Agricultural Enclave.
- Clarify standards for "shielded" street lights to be consistent with similar requirements in Art. 5 for Outdoor Lighting.

#### CHAPTER F TRADITIONAL DEVELOPMENT DISTRICTS (TDDs)

#### Section 2 General Standards

#### A. Applicability

- 1. Streets, Sidewalks, and Alleys
  - f. Utilities and Lighting
    - 2) Lighting

### a) Street Lighting

Street lighting shall be provided along all streets and alleys, subject to Art. 5.E.4.E, Outdoor Lighting, and the standards in Table 3.F.2.A, TDD Street Lighting Standards. A minimum of one light fixture shall be located at every crosswalk.

#### (1) Exurban-Rural Tiers

- (a) Lights are optional for residential streets.
- (b) All lights must be fully shielded <u>utilizing full cut off luminaries per the</u> Illuminating Engineer Society of North America (IESNA) definition for full

#### Notes:

- <u>Underlined</u> indicates <u>new</u> text.
- Stricken indicates text to be deleted. If being relocated, or partially relocated, destination is noted in bolded brackets [Relocated to:] or [Partially relocated to:].
- Italicized indicates relocated text. Source is noted in bolded brackets [Relocated from: ].
- A series of four bolded ellipses indicates language omitted to save space.

#### - .... A S

LDRAB/LDRC

# AGRICULTURAL ENCLAVE OVERLAY (AGEO) SUMMARY OF AMENDMENTS

(Updated 6-20-14)

cutoff which allows for zero percent of lumens above 90 degrees from nadir.

#### (2) AGEO

All lights must be fully shielded in accordance with the standards for the Exurban and Rural Tiers.

Part 14. ULDC Art. 3.F.2.A.4, Landscaping and Buffering [Related to Traditional Development Districts (pages 206-207 of 229), is hereby amended as follows:

Reason for amendments: [Planning, Zoning, & Building] Reduce minimum street trees required to allow for greater flexibility in accommodating sidewalks, utilities, street crossings and other similar features associated with more dense small lot neighborhoods and urban environments anticipated within traditional forms of development. Ratio for palm tree option when adjacent to covered walkways has been retained at the original one per 30 foot ratio, as palms do not provide the same level of shade or streetscape at maturity.

#### CHAPTER F TRADITIONAL DEVELOPMENT DISTRICTS (TDDs)

#### Section 2 General Standards

#### A. Applicability

2

3

4

5

6 7 8

9

10

11

12

13 14

15

16

17

18 19

20 21

22

23

24

25 26

27

28

29

4. Landscaping and Buffering

In addition to the requirements in Art. 7, Landscaping, the following standards apply: **[Ord. 2005 – 002]** 

d. Street Trees

Street trees shall be provided along sidewalks, subject to the following standards:

1) Number

<u>A minimum of one</u> <u>One</u> canopy tree shall be <u>required</u> planted for every <u>40</u> <u>30</u> lineal feet of street frontage. Palm trees may be substituted for a canopy tree on a <u>4:1</u> <u>4:3</u> basis along a frontage with a covered walkway.

2) Minimum Height

14 feet.

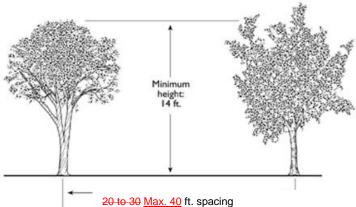
3) Minimum Diameter

2.5 inches, measured 4.5 feet above grade.

4) Spacing

Trees shall be spaced between 20 to 30 a maximum of 40 feet on center.





30 31 32

33

34

Part 15. ULDC Art. 3.F.3.A, Specific Purposes [Related to Traditional Neighborhood Development] (page 208 of 229), is hereby amended as follows:

**Reason for amendments:** [Planning, Zoning, & Building] Recognize that there other forms of non-vehicular transportation that are desireable within a Traditional Neighborhood Development;

#### 35 CHAPTER F TRADITIONAL DEVELOPMENT DISTRICTS (TDDs)

#### 36 Section 3 Traditional Neighborhood Development (TND)

- Underlined indicates new text.
- Stricken indicates text to be deleted. If being relocated, or partially relocated, destination is noted in bolded brackets [Relocated to:] or [Partially relocated to:].
- Italicized indicates relocated text. Source is noted in bolded brackets [Relocated from: ].
- A series of four bolded ellipses indicates language omitted to save space.

## AGRICULTURAL ENCLAVE OVERLAY (AGEO) SUMMARY OF AMENDMENTS

(Updated 6-20-14)

1	Α.	Specific	<b>Purpose</b>	S

The purpose of the TND district is to:

3. Encourage a variety of non-vehicular modes of transportation, such as walking and, bicycling, segways, equestrian, golf carts where permitted by F.S., and water oriented uses such as kayaks, canoes or stand up paddle boards, to reduce the need for local automobile trips;

3 4

5 6

> ULDC Art. 3.F.3.C.3, Minimum Development Threshold [Related to Traditional Part 16. Neighborhood Development] (page 208 of 229), is hereby amended as follows:

11 12

Reason for amendments: [Planning, Zoning, & Building] Exception for Agricultural Enclave (AGE) TND is no longer applicable with deletion of the Allocation Plan option.

#### **CHAPTER F** TRADITIONAL DEVELOPMENT DISTRICTS (TDDs) 13

14 Section 3. **Traditional Neighborhood Development (TND)** 

C. Thresholds

A TND shall comply with Table 3.A.3.D, TDD Corresponding Land Use, and the following: [Ord. 2006-004]

**Minimum Development Threshold** 

Any TND or single project of TNDs with more than 320 acres shall be developed as a TTD, excluding AGE TNDs. [Ord. 2006-004] [Ord. 2010-022]

15

16

17 18

19

20

Part 17. ULDC Art. 3.F.3.E.4.b.6), Required Amenities [Related to Neighborhood Square and Traditional Neighborhood Development] (pages 212-13 of 229), is hereby amended as

25 26 27

30

31

32

33

34

35 36

37

Reason for amendments: [Planning, Zoning, & Building] As noted in similar amendments several years back for Traditional Marketplace Development, originally proposed minimum seating requirements are excessive.

#### **CHAPTER F** TRADITIONAL DEVELOPMENT DISTRICTS (TDDs) 28

29 Section 3. **Traditional Neighborhood Development (TND)** 

E. Land Use Zones

4. Neighborhood Square

**Neighborhood Parks** 

**Required Amenities** 

Neighborhood squares shall include street furniture for outdoor seating and other amenities such as gazebos, fountains, statuary, flag poles, kiosks, and benches. At least one lineal foot of seating area shall be provided for each 30100 square feet of park area. Seating area may include wooden benches, seating walls, and retaining walls where the seating area is between 16 inches and 30 inches above grade.

Part 18. ULDC Art. 3.F.3.E.5.e, Garages [Related to Residential Uses and Traditional Neighborhood Development] (pages 212-13 of 229), is hereby amended as follows:

42 43

46

Reason for amendments: [Planning, Zoning, & Building] Allow for increase in garage size for front load garages subject to desirable architectural embellishment of requiring a porte cochere to screen the garage and improve the front façade appearance, and limitation on width of driveway to mitigate impacts to streetscape.

- TRADITIONAL DEVELOPMENT DISTRICTS (TDDs) 44 **CHAPTER F**
- **Traditional Neighborhood Development (TND)** 45 Section 3.
  - E. Land Use Zones
- 5. Residential Uses 47

- Underlined indicates new text.
- Stricken indicates text to be deleted. If being relocated, or partially relocated, destination is noted in bolded brackets [Relocated to: ] or [Partially relocated to: ].
- Italicized indicates relocated text. Source is noted in bolded brackets [Relocated from: ].
- .... A series of four bolded ellipses indicates language omitted to save space.

# AGRICULTURAL ENCLAVE OVERLAY (AGEO) SUMMARY OF AMENDMENTS

(Updated 6-20-14)

#### e. Garages

2

3

4

7

8

9

10

11 12

13

14

15

16 17 18

19

20

21

22

23

24 25

26 27

28 29

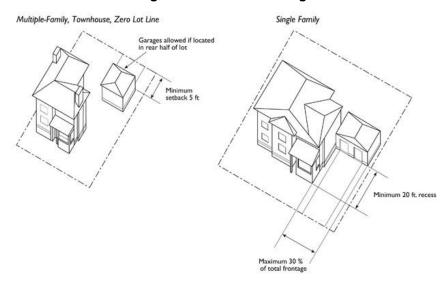
30

31

32

Garages are permitted in the rear half of the lot only. Garages accessible from an alley shall be setback a minimum of five feet from the rear property lot line.

Figure 3.F.3.E - TND Garages



#### 1) Exception for Single family or ZLL

Garages may be attached to a single family house or ZLL if recessed a minimum of 20 feet from the front facade of the house. Attached garages shall occupy a maximum of 30 percent of the total frontage of the house, as determined by the total length between the two main exterior walls nearest to the interior property lines, including the garage but excluding any attached structures, such as a porch, deck or patio. Attached garages may be increased to a maximum of 40 percent of the total frontage of the house, when a porte cochere connected to the dwelling and located in front of the garage, and the driveway is limited to a maximum of 16 feet in width.

# Part 19. ULDC Art. 3.F.3.E.5.g, Porches and h. Balconies and Patios [Related to Residential Uses and Traditional Neighborhood Development] (pages 212-13 of 229), is hereby amended as follows:

## Reason for amendments: [Planning, Zoning, & Building]

- 1. Allow for alternative means of achieving requirement for a raised front porch, and by default minimum 1<sup>st</sup> floor living area, to recognize alternative building forms other than traditional homes with front steps, allow for improved ADA compliance and accessibility, among others.
- Allow for encroachment of porches and porta cochere's within a front setback space permitting.
   Minimum build to standards are established to encourage improved natural survellience of the
   streetscape, improving overall neighborhood safety, while having equally beneficial results on
   neighborhood interaction.

#### CHAPTER F TRADITIONAL DEVELOPMENT DISTRICTS (TDDs)

## Section 3. Traditional Neighborhood Development (TND)

#### E. Land Use Zones

- 5. Residential Uses
  - g. Porches

All single family and ZLL dwellings shall have a front porch, raised a minimum of 18 inches from the finished grade, or from the sidewalk located in the front yard within the R-O-W.

- 1) Size
  - Porches shall have a minimum depth of six feet and a minimum width of 12 feet.
- 2) Enclosure

#### Notes:

- <u>Underlined</u> indicates <u>new</u> text.
- Stricken indicates text to be deleted. If being relocated, or partially relocated, destination is noted in bolded brackets [Relocated to:] or [Partially relocated to:].
- Italicized indicates relocated text. Source is noted in bolded brackets [Relocated from: ].
- A series of four bolded ellipses indicates language omitted to save space.

LDRAB/LDRC

# AGRICULTURAL ENCLAVE OVERLAY (AGEO) SUMMARY OF AMENDMENTS

(Updated 6-20-14)

Porches shall comply with the definition of TND, porch in Art. 1.I, Zoning Definitions and Acronyms.

#### 3) Setback Encroachment

A porch, and attached porte cochere where applicable, may encroach a maximum of 25 percent into a front or side street setback, provided there is no utility easement overlap.

#### h. Balconies and Patios

A minimum of 20 percent of the total number of dwelling units on each floor in a multi-family structure shall have individual balconies and/or patios.

#### 1) Setback Encroachment

A single family or ZLL patio may encroach a maximum of 25 percent into a front or side street setback, provided there is no utility easement overlap. A balcony may encroach a maximum of six feet into a front or side street setback, provided there is no utility easement overlap.

# Part 20. ULDC Table 3.F.3.E, TND Residential Lot Size and Setback Regulations [Related to Residential Uses and Traditional Neighborhood Development] (page 215 of 229), is hereby amended as follows:

#### Reason for amendments: [Planning, Zoning, & Building]

- Delete requirement for minimum or maximum multi-family lot size, similar to standards for the Multifamily residential Zoning district. Maximum lot size will be regulated by maximum block perimeter permitted within a TND.
- 2. Clarify that rear load garages fronting on an alley shall be setback a minimum of 5 feet.

Table 3.F.3.E - TND Residential Lot Size and Setback Regulations

	011 1012 1112 110		and Setback Regula				
Regulation	Single family	ZLL	Townhouse	Multi-Family (1)			
Minimum Lot Size	5,000 sq. ft.	3,000 sq. ft.	1,000 sq. ft.	<del>5,000 sq. ft.</del> <u>-</u>			
Maximum Lot Size	40,000 sq. ft.	15,000 sq. ft.	8,000 sq. ft.	<del>50,000 sq. ft.</del> <u>-</u>			
Minimum Lot Width	50 ft.	40 ft.	16 ft.	50 ft.			
Minimum Lot Depth	75 ft.	75 ft.		75 ft.			
Front Setback	10 ft. min.	10 ft. min.	5 ft. min.	no min.			
Side Setback	5 ft. min.	0 ft. on zero lot line ZLL side and 10 ft. on	no minimum	5 ft. min.			
		other	15 ft. separation	15 ft. separation			
			10 ft. adjacent to Single	20 ft. adjacent to Single			
			family or ZLL Houses	family or ZLL Houses			
Side Street Setback	10 ft. min.	10 ft. min.	10 ft. min.	10 ft. min.			
Rear Setback	10 ft.	10 ft. min.	15 ft. min.	15 ft. min.			
	5 ft. min. for	5 ft. min. for	5 ft. min. for accessory	<u>-</u>			
	accessory Structures,	accessory Structures or alley	Structures or alley				
	5 ft. min. for a garage	5 ft. min. for a garage	5 ft. min. for a garage				
	accessible from an	accessible from an on	accessible from an alley.				
<u>alley.</u> alleys							
[Ord. 2012-027]							
Notes:							
<ol> <li>Multi-family units located in a Neighborhood Center shall be subject to the lot sizes of that Use Zone.</li> </ol>							

## Part 21. ULDC Art. 3.F.4.A, Purpose [Related to Traditional Marketplace Development] (page 215 of 229), is hereby amended as follows:

**Reason for amendments:** [Planning, Zoning & Building] Allow for any required mixed uses to be vertically or horizontally integrated to provide greater flexibility in uses within non-residential and recognize that separate multi-family or Townhouse homes can be used to achieve required integration of uses.

#### 27 CHAPTER F TRADITIONAL DEVELOPMENT DISTRICTS (TDDs)

#### 28 Section 4. Traditional Marketplace Development (TMD)

#### Notes:

- Underlined indicates new text.
- Stricken indicates text to be deleted. If being relocated, or partially relocated, destination is noted in bolded brackets [Relocated to:] or [Partially relocated to:].
- Italicized indicates relocated text. Source is noted in bolded brackets [Relocated from: ].
- A series of four bolded ellipses indicates language omitted to save space.

2

3

4

5 6 7

8 9

10 11

12

13

14

15 16 17

18

19 20

21

LDRAB/LDRC

## AGRICULTURAL ENCLAVE OVERLAY (AGEO) SUMMARY OF AMENDMENTS

(Updated 6-20-14)

1
2
3
4
5
6
7
8
9
10

11

12

13

14

15

16

17

18

19 20

21 22

25

26 27

28

29

30

31

32 33

34

35

36

37 38

39

40

41

42

43

49

A. Purpose

The purpose of the TMD district is to: [Ord. 2005 - 041]

2. Provide housing opportunities through vertically integrated residential uses; [Ord. 2005 -

Part 22.

ULDC Art. 3.F.4.D.1.b, Permitted Locations [Related to Traditional Marketplace Development] (page 215 of 229), is hereby amended as follows:

Reason for amendments: [Planning, Zoning & Building]

- Term Village Center deleted with Allocation Plan.
- 2. Additional reminder that a Traditional Marketplace Development (TMD) is permitted as a Pod within a TTD.

#### **CHAPTER F** TRADITIONAL DEVELOPMENT DISTRICTS (TDDs)

#### Section 4. Traditional Marketplace Development (TMD)

#### D. Development Standards for all TMDs

The following standards apply to TMDs located in all tiers: [Ord. 2005 - 002]

- 1. General Standards
  - b. Permitted Locations
    - 1) Within the CL designations in Exurban, Rural and AGR Tiers. [Ord. 2005 002]
    - 2) Within the CL/CH designations in the U/S Tier. [Ord. 2005 002]
    - 3) Within an area designated as a Village Center TMD Pod within an AGE TTD. [Ord. 2010-022]

23 24

> Part 23. ULDC Art. 3.F.4.D.9, Exemptions [Related to Building Design and Transparency in a Traditional Marketplace Development] (page 215 of 229), is hereby amended as follows:

> Reason for amendments: [Planning, Zoning & Building] Allow for minor expansion of exemption from building transparency requirements for uses requiring privacy such as a medical office, subject to additional documentation verifying that no other interior site layout for reception or waiting areas can be used to meet the minmum transparency requirements and exterior architectural embellishments that replicate the required transparency.

#### **CHAPTER F** TRADITIONAL DEVELOPMENT DISTRICTS (TDDs)

#### Section 4. **Traditional Marketplace Development (TMD)**

#### D. Development Standards for all TMDs

- 9. Building Design
  - **Transparency** 
    - 2) Exemption

Indoor movie or any type of theater shall be exempt from the Secondary and Perimeter Frontage transparency requirements. The minimum transparency requirement may be reduced by up to 75 percent for medical offices and other similar uses that require privacy as determined by the Zoning Director, subject to the following:

- (a) Documentation that there are no interior layout options to maximize use of lobby, reception or other similar areas to attain required transparency; and,
- (b) Use of architectural embellishment that provide the appearance commersurate with the reduction in required transparency. [Ord. 2010-022]

This space intentionally left blank.

- Underlined indicates new text.
- Stricken indicates text to be deleted. If being relocated, or partially relocated, destination is noted in bolded brackets [Relocated to: ] or [Partially relocated to: ].
- Italicized indicates relocated text. Source is noted in bolded brackets [Relocated from: ].
- .... A series of four bolded ellipses indicates language omitted to save space.

## AGRICULTURAL ENCLAVE OVERLAY (AGEO) SUMMARY OF AMENDMENTS

(Updated 6-20-14)

•
2
3
4
5

## **ARTICLE 5 – SUPPLEMENTARY STANDARDS**

6

Part 24. ULDC Art. 5.A.3.B, Agriculture Enclave (AGE) [Related to Deviations], (page 9 of 100), is hereby amended as follows:

Reason for amendments: [Current language is no longer applicable and requires deletion to be consistent with changes to Article 3.]

CHAPTER A 7 **GENERAL** 

8 Section 1 **Purpose and Intent** 

- The purpose and intent of this Article is to establish minimum standards for accessory and temporary 9 10 uses, design standards, parks and recreation, performance standards, legal documents, and density
- 11 bonus programs.
- **Definitions** 12 Section 2
- See Art. 1.I, DEFINITIONS & ACRONYMS 13
- 14 Section 3 **Deviations**

15 Deviation(s) from the provisions of this Article may be permitted for the following: [Ord. 2007-013] [Ord. 16 2010-022]

A. PO Zoning District

17 18 19

20

21

B. Agricultural Enclave (AGE)

village center, civic sites, or Suburban Transect neighborhood center, general or edge may apply the requirements of the U/S Tier, where applicable. 2010-0221

Part 25. ULDC Art. 5.B.1.A.1.d.2), AR District and Rural Transect (page 10 of 100), is hereby amended as follows:

26 27

29

30

31

32 33

34

Reason for amendments: [Current language is no longer applicable and requires deletion to be consistent with changes to Article 3.]

#### **CHAPTER B ACCESSORY AND TEMPORARY USES** 28

Section 1 **Supplementary Regulations** 

A. Accessory Uses and Structures

1. General

The following standards in this Section shall apply to all development in standard, PDD or TDD zoning districts, unless otherwise stated: [2007-001]

- Setbacks, Accessory Structure
  - 2) AR District and AGE Rural Transect

39

Part 26. ULDC Art. 5.F.1.B.2, AG Enclave (AGE) (page 62 of 100), is hereby amended as follows:

Reason for amendments: [Language no longer applicable due to TTD rezoning.]

#### **LEGAL DOCUMENTS** 40 **CHAPTER F**

Any legal documents requiring PBC approval shall be reviewed prior to submission by a licensed 41 attorney. This shall include documents required by Code or as a condition of any land use approval. For 42

- 43 the purposes of the provisions, "legal documents" shall include, but not be limited to, the following types
- 44 of documents: restrictive covenants, easements, agreements, access agreements, removal agreements,
- 45 unity of control, and unity of title. Any document that follows exactly the language of a PBC-approved
- 46 form is exempt from this requirement.

#### **Maintenance and Use Documents** 47 Section 1

- Underlined indicates new text.
- Stricken indicates text to be deleted. If being relocated, or partially relocated, destination is noted in bolded brackets [Relocated to: ] or [Partially relocated to: ].
- Italicized indicates relocated text. Source is noted in bolded brackets [Relocated from: ].
- .... A series of four bolded ellipses indicates language omitted to save space.

# AGRICULTURAL ENCLAVE OVERLAY (AGEO) SUMMARY OF AMENDMENTS

(Updated 6-20-14)

### B. Applicability

2

3

4

5

6

7

8 9

10

11

12

13 14

15 16

17

18 19

20

21

22 23

24

25

26

27 28

29 30

31

32 33

#### General

This Chapter shall apply to all developments subject to review by the DRO as delineated elsewhere in this Code. Developments for which waivers of platting are administratively obtained shall also comply with the requirements of this Chapter. [Ord. 2010-022]

#### 2. AG Enclave (AGE)

A Master Property Owner's Association shall be established in accordance with the requirements of this section, for all Development Orders for a Rezoning, Requested or Conditional use, or related Development Order Amendment subject to the requirements of the AGEO. The Master Property Owner's Association shall be established concurrent with the first AGEO Development Order approval, and shall be amended to include all subsequent AGEO Development Orders, where applicable. [Ord. 2010-022]

### **ARTICLE 7 - LANDSCAPING**

Part 27. ULDC Table 7.C.3, Minimum Tier Requirements (pages 15 - 16 of 50), is hereby amended as follows:

Reason for amendments: [The subject language is no longer applicable.]

#### CHAPTER C MGTS TIER COMPLIANCE

#### Section 3 Exurban and Rural Tiers

The Exurban and Rural Tiers primarily consist of larger residential lots and require the use of more informal design patterns that incorporate reduced impervious areas; preservation of native vegetation, lakes and other similar open space areas; and, more naturalistic landscaped areas. Non-residential uses shall also provide for the increased use of landscape materials in perimeter buffers, parking areas and building foundation plantings; dispersed parking with additional screening from adjacent roadways and residential uses; and, compliance with rural architectural design guidelines where applicable. [Ord. 2009-040]

#### A. Agricultural Enclaves (AGE) Exemption

The landscaping standards for the U/S Tier may be applied to AGE Suburban Transect Village Centers, Neighborhood Center and General Sub-zones. [Ord. 2010-022]

Table 7.C.3 - Minimum Tier Requirements

	Table 7.C.3 - Williamu	in Her Kequirements					
Code Requirements	U/S Tier 8	AGR and Glades Tiers	Exurban and Rural Tiers				
Landscape Buffers <sup>7</sup>							
Interior Landscaping <sup>7</sup>							
Plant Standards <sup>7</sup>							
Foundation Planting <sup>6 7</sup>							
[Ord. 2005-002] [Ord. 2006-004] [Ord. 2009-040] [Ord. 2010-022] [Ord. 2011-001]							
Notes:							
8. U/S Tier standards may be applied to a PUD or TDD with a village center, civic site, or suburban center, general or edge subarea.  [Ord. 2010-022]							

This space intentionally left blank.

#### Notes:

- <u>Underlined</u> indicates <u>new</u> text.
- Stricken indicates text to be deleted. If being relocated, or partially relocated, destination is noted in bolded brackets [Relocated to:] or [Partially relocated to:].
- Italicized indicates relocated text. Source is noted in bolded brackets [Relocated from: ].
- A series of four bolded ellipses indicates language omitted to save space.

# AGRICULTURAL ENCLAVE OVERLAY (AGEO) SUMMARY OF AMENDMENTS

(Updated 6-20-14)

## **ARTICLE 8 - SIGNAGE**

Part 28. ULDC Table 8.G.1.A – Wall Sign Standards, and Table 8.G.2.A, Freestanding Sign Standards (pages 24 and 26 of 40), is hereby amended as follows:

Reason for amendments: [Existing language no longer applicable.]

Table 8.G.1.A - Wall Sign Standards

	rable e.e. The Wall eight Clandards					
		U/S Tier (3)	AGR Tier	Exurban, Rural, and Glades Tiers(3)		
[Ord. 2005-002] [Ord. 2009-040] [Ord. 2010-022] [Ord. 2012-027] [Ord. 2013-021]						
Notes:						
3. Development within the Suburban Transect Zone of an AGE may apply the U/S Tier standards. [Ord. 2010-022]						

Table 8.G.2.A - Freestanding Sign Standards

Table C.C.E.A Treestanding Cigir Clandards					
	U/S Tier (4)	AG-R Tier	Exurban, Rural, and Glades Tiers (4)		
[Ord. 2005-002] [Ord. 2006-036] [Ord. 2010-022]					
Notes:					
4. Development within the Suburban Transect Zone of an AGE may apply the U/S Tier standards.					

 $\label{thm:coder} \mbox{$U:\Zoning\CODEREV\2014\LDRAB\Meetings\6-25-14 Special Meeting\4 Final Packet\Exh. C-Agricultural Enclave Overlay.docx} \label{thm:codered} \mbox{$U:\Zoning\CODEREV\2014\LDRAB\Meetings\6-25-14 Special Meeting\4 Final Packet\Exh. C-Agricultural Enclave Overlay.docx} \mbox{$U:\Zoning\CODEREV\2014\LDRAB\Meeting\8-25-14 Special Meeting\9-25-14 Special Meeting\9-25-1$ 

#### Notes:

- <u>Underlined</u> indicates <u>new</u> text.
- Stricken indicates text to be deleted. If being relocated, or partially relocated, destination is noted in bolded brackets [Relocated to:] or [Partially relocated to:].
- Italicized indicates relocated text. Source is noted in bolded brackets [Relocated from: ].
- A series of four bolded ellipses indicates language omitted to save space.

LDRAB/LDRC